

# DISTRICT ENVIRONMENT PLAN 2024

south 24 parganas, West Bengal

OFFICE OF THE DISTRICT MAGISTRATE & COLLECTOR, SOUTH 24 PARGANAS ALIPORE, KOLKATA- 700027

# **District Environment Plan** SOUTH 24 PARGANAS DISTRICT

WEST BENGAL



2024

#### **OFFICE OF THE DISTRICT MAGISTRATE & COLLECTOR**

#### **SOUTH 24 PARGANAS**

ALIPORE, KOLKATA - 700027

TABLE OF CONTENTS					
SI.No	Particulars	Page No			
1	Introduction	3			
2	Brief Profile of District South 24 Parganas	5			
2.1	District Administration	6			
2.2	Location and Geography	7			
2.3	Demography	7			
2.4	Rivers, Wetlands & Water resources	9			
2.5	Coastal areas	13			
2.6	Geology and Hydrogeology	15			
2.7	Groundwater Quality	15			
2.8	Soil	16			
2.9	Forests and Mangroves	16			
2.10	Topography, Physiography and Land Use	20			
2.11	Industrial Development	23			
2.12	Mining Activity	24			
2.13	Climate	25			
3	Waste Management Plan	26			
3.1	Solid Waste Management	26			
3.2	Plastic Waste Management	31			
3.3	C&D Waste Management	32			
3.4	Bio – Medical Waste Management	34			
3.5	Hazardous Waste Management.	37			
3.6	E-Waste Management	39			
4	Water Quality Management Plan	40			
5	Domestic Sewage Management Plan.	43			
6	Industrial Wastewater Management Plan	45			
7	Air Quality Management Plan.	46			
8	Mining Activity Management Plan	49			
9	Noise Pollution Management Plan	50			
10	Sundarban Mangroves Management Plan	52			
11	Wetlands Management Plan	54			
Annexure I	Water Quality Data –South 24 Parganas	57			
Annexure II	Air Quality Data –South 24 Parganas	65			
An <mark>nexur</mark> e III	Important Environmental Laws and Regulations for Coastal Districts	67			



## Introduction

Hon'bleNationalGreenTribunalin*O.A.No.710/2017*dated15.07.2019furtherinO.A.No. 360/2018, (M.A.No.823/2018) (SLP(Civil)No.2959/2014), dated26/09/2019ordered to form the District Committee(as a part of District Planning Committee under Article243ZD) for thepreparation of DistrictEnvironmentPlanasaConstitutionalprovisionsunderArticles243G, 243W, 243ZD readwithSchedules11and12andRule 15of theSolidWasteManagementRules, 2016.

As per Hon'ble NGT Orderdated26/09/2018in OA360/2018, an inventory has been generated for South 24 Parganas District in theformatdevelopedbyCPCB"OA360NGT District informationplan.xlsx".

A meeting of the District Committee to formulate the District Environment Plan for South 24 Parganas District was held on 08/07/2021 and the first District Environment Plan was published in 2021 through the official website of the District's www.s24pgs.gov.in.

Further, in compliance of the order passed by the Hon'ble NGT on 08.02.2022 in the matter of OA 360/2018 and in connection with OA 351/2019 for updating and implementing District Environment Plan a meeting of the District Committee was held on 24/03/2022. As per resolution taken in the said meeting the District Environment Plan was updated with inclusion of Wetlands Management to its present form.

In the above said meeting the District Committee for South 24 Parganas has also been revised and extended comprising of the following members:

Sl.No	Designation	Position
1.	District Magistrate & Collector, South 24 Parganas	Chairman
2.	Additional District Magistrate (Land Reforms), South 24 Parganas	Convener
3.	Additional District Magistrate (Development), South 24 Parganas	Member
4.	Additional District Magistrate (Zilla Parishad), South 24 Parganas	Member
5.	CMOH, South 24 Parganas Health District	Member
6.	CMOH, Diamond Harbour Health District	Member
7.	Chief Engineer South, Irrigation & Waterways department	Member
8.	District Forest Officer, South 24 Parganas, South 24 Parganas	Member
9.	Officer in Charge, Environment, South 24 Parganas	Member
10.	Officer in Charge, Municipal Affairs, South 24 Parganas	Member
11.	Officer in Charge, Information Technology, South 24 Parganas	Member
12.	District Nodal Officer, MGNREGA, South 24 Parganas	Member
13.	Dy. Secretary Zilla Parishad, South 24 Parganas	Member
14.	Executive Officer, GBDA , South 24 Parganas	Member
15.	Regional Transport Officer, South 24 Parganas	Member
16.	Sr. Environmental Engineer , West Bengal Pollution Control Board, Alipore	Member
17.	Executive Engineer, PHED and SWO-I, South 24 Parganas	Member

18.	Executive Engineer, PHED and ED, South 24 Parganas	Member
19.	Sr. Geologist, South 24 Parganas	Member
20.	District Information & Cultural Officer, South 24 Parganas	Member
21.	General Manager, District Industries Centre, South 24 Parganas	Member
22.	Executive Officer, Baruipur Municipality	Member
23.	Executive Officer, Budge Budge Municipality	Member
24.	Executive Officer, Joynagar Mazilpur Municipality	Member
25.	Executive Officer, Diamond Harbour Municipality	Member
26.	Executive Officer, Maheshtala Municipality	Member
27.	Executive Officer, Pujali Municipality	Member
28.	Executive Officer, Rajpur Sonarpur Municipality	Member
29.	Representative of the Chairman, District Legal Services Authority	Member
30.	Representative of the Superintendent of Police, Baruipur Police District	Member
31.	Representative of the Superintendent of Police, Sundarban Police District	Member
32.	Representative of the Superintendent of Police, Diamond Harbour Police District	Member

This DEP has been prepared in line with the model District Environment Plan (DEP) of CPCB and updated with inclusion of Wetlands Management Plan in compliance of the Order of the Hon'ble National Green Tribunal and covers following thematic areas:

#### 1. Waste ManagementPlan

- SolidWasteManagement
- Plastic WasteManagement
- C&DWaste Management
- BiomedicalWasteManagement
- HazardousWaste Management
- E-Waste Waste Management
- 2. WaterQualityManagementPlan
- 3. DomesticSewageManagementPlan
- 4. IndustrialWastewaterManagementPlan
- 5. AirQualityManagementPlan
- 6. MiningActivityManagementplan
- 7. NoisePollutionManagementPlan
- 8. Sundarban Mangroves Management Plan
- 9. Wetlands Management Plan

Periodic review of the environment plan will be done by the District Committee and action points as identified in the plan shall be taken up with all concerned offices and departments for timely implementation under the overall supervision and guidance of the committee.

## CHAPTER - 2

## **Brief Profile of the District**

The name of 24 Parganas District is derived from the number of Parganas (divisions) contained in the zamindari of Kolkata, which was ceded to the East India Company by Mir Jafar in 1757. This district was split into two districts – North 24 Parganas and South 24 Parganas.The South 24Parganas district got its recognition as full-fledged district on 1st March, 1986.

The present South 24 Parganas , headquartered at Alipore , is the largest district of West Bengal by area : 9960 Sq KM and the second largest by population with 81,61,961 (Males : 41,73,718 Females : 39,88,183 :Census 2011). The State of West Bengal has area of 88,752Sq KM with the population of 9,13,47,736 (Census 2011).

The district has the total forest coverage of 4,220 Sq KM (Reserved: 4,177 Sq KM, Protected: 42 Sq KM and Unclassed: 1 Sq. KM).



## 2.1 District Administration

#### A. Administrative Set Up

The District Magistrate is in the helm of the district. The district has 5 Subdivisions, 33 Police Stations, 29 Community Development Blocks-Panchayat Samities, 7 Municipalities and 312 Gram Panchayats for 4,324 villages.

The District Magistrate is responsible for the overall governance of the district including law and order. He/She is assisted by a number of Additional District Magistrates and a number of district level Officers in discharging the responsibility towards the management of the administration. At the Sub- divisional level, this responsibility rests on the Sub-divisional Officers. At the lowest stair of administrative ladder, each of the twenty nine Blocks has a Block Development Officer, who in turn, is assisted by the Block level Officers of various departments for smooth running of the field level administration.

#### **B. Local Institutions**

As a policy decision, the State of West Bengal has a decentralized model of development. The development of an area of the district is undertaken by the elected representatives. The task for implementing those decisions and overseeing the progress of the projects rests on the administration of the respective level. The apex institution for local governance of the district is the Zilla Parishad . For each of the 29 CD Blocks, the corresponding local governance institution is the respective Panchayat Samity. At grass root levels, there are 312 Gram Panchayats. The District Magistrate functions as the ex-officio Executive Officer of the Zilla Parishad. The BDO functions as the ex-officio Executive Officer of the concerned Panchayat Samity. At village level, the local residents attend Gram Sansad meetings and participate actively in the village development activities. In the municipal areas of the district, elected Municipal Boards oversee the overall development of urban areas through several Municipal Committees. At the urban grass root level, each municipal wards has a ward committee that formulates urban development schemes for the ward and supervises and monitor their executions.

s	l. Nameof the Sub-division	Blocks underSub-division	Municipalities under Sub-division
1	Alipore (Sadar)	Bishnupur-I,Bishnupur-II,Budge Budge-I,Budge Budge-II&T/	Budge Budge,Pujali, Maheshtala.
2	Baruipur	Baruipur, Bhagore-I,Bhagore-II, Joynagar-I,Joynagar-II,Kultali& Sonarpur.	Baruipur, Rajpur Sonarpur, Joynagar Majilpur.
З	Diamond Harbour	D\Harbour-I,D\Harbour-II,Falta, Kulpi,Magrahat-I,Magrahat-II, Mandirbazar,Mathurapur-I	DiamondHarbour.
4	Kakdwip	Kakdwip,Namkhana,Patharpratima& Sagar.	Nil
5	Canning	Basanti, Canning-I, Canning-II, Gosaba	Nil

## 2.2 Location and Geography

South 24-Parganas district is located between 22°30'45" to 20°29'00" North latitude and between 89°4'56" and 88°3'45" East longitudes, with a total geographical area of 9,960 sq.km. It is the largest district in West Bengal, and Alipore is the district headquarter town. District is bounded by the river Hooghly in the west, Bay of Bengal in the south, Kolkata city and North 24 Parganas in the north. It shares its eastern boundary with Bangladesh and Bidya and Matla River.

Shady trees of lush green forests of Sundarbans, paddy fields adjacent to interlacing network of rivers, remnants of ancient monuments, temples, masjids and churches creates the diversified backdrop of district South Twenty Four Parganas. South 24 Parganas is famous for :

#### <u> Kapil Muni's Ashram –Ganga Sagar Mela:</u>

The famous pilgrimage of Kapil Muni Ashram at Ganga Sagar is located in the Sagar Island in the mouth of sacred river Ganga as a continental shelf of Bay of Bengal. Kapil Muni is believed to be a saint with heavenly powers and his ashram at this place has mythological links of the story of descend of river Ganga from the heaven to the mortal earth by King Bhagirath, the descendant of Suryavanshi King Sagar. The Sagar Island is very famous for the pilgrimage of the Hindu devotees across the country and every year the famed Ganga Sagar Mela is organised here to commemorate the Makar Sankranti (Winter Solistice). This Mela is undoubtedly the biggest event of the district and during the festivities; millions of pilgrims across the country come to the island to take a holy deep in the confluence on the auspicious day of Makar Sankranti (14th or 15th of January every year).

#### The Royal Bengal Tiger of Sundarban

The Indian part of the world's largest mangrove ecosystem of Sundarban is mostly spread over the district South Twenty Four Parganas and Royal Bengal Tiger marks the symbol of this large forest. This large mammal once ruled the forests of Sundarban. With enlargement of human habitation it became prey to the decrease in habitational area and frequent attack of the poachers. In 2010, Royal Bengal Tigers have been marked as `endangered' by the International Union for Conservation of Nature. At present there are about only 100 tigers remaining in Indian part of the Sundarbans.

## 2.3 Demography

The district has area of 9,960 sq Km with population of 69,06,689 (Rural Population Males 29,97,270, Females: 28,23,199 Total: 58,20,469, Urban Population Males 5,67,723, Females: 5,18,497, Total: 10,86,220) in 2001 census, which has become 81, 61, 961 in 2011 census. (Rural Population Males 31,09,219, Females: 29,64,969 Total: 60,74,188, Urban Population Males 10,23,214, Females: 10,23,214, Total: 20,87,773).

The population density is staggeringly high in Sadar, Diamond Harbour and Baruipur subdivisions with the highest concentration expectedly in Sadar Sub Division and the lowest in Kakdwip Sub Division.

Description	2001	2011
Population	69.07 Lakhs	81.62 Lakhs
Actual Population	6,906,689	8,161,961
Male	3,564,993	4,173,778
Female	3,341,696	3,988,183
Population Growth	20.85%	18.17%
Area Sq. Km	9,960	9,960
Density/km2	693	819
Proportion to West Bengal	8.61%	8.94%
Population		
Sex Ratio (Per 1000)	937	956
Child Sex Ratio (0-6 Age)	964	963
Average Literacy	69.45	77.51
Male Literacy	79.19	83.35
Female Literacy	59.01	71.4
Total Child Population (0-6 Age)	1,050,120	1,025,679
Male Population (0-6 Age)	534,626	522,552
Female Population (0-6 Age)	515,494	503,127
Literates	4,067,343	5,531,657
Male Literates	2,399,713	3,043,277
Female Literates	1,667,630	2,488,380
Child Proportion (0-6 Age)	15.20%	12.57%
Boys Proportion (0-6 Age)	15.00%	12.52%
Girls Proportion (0-6 Age)	15.43%	12.62%

Census 2011 Data of South 24 Parganas District

Source : <u>https://www.census2011.co.in/census/district/17-south-twenty-four-parganas.html</u>

SL No.	Block / Municipality	Population 2011 (Provisional Population Total					
SI. 190.	Block / Municipality	Persons	Males	Females	Others		
1	Baruipar	432870	222326	210514	30		
2	Basanti	336151	171549	164597	5		
3	Bhangar - I	249120	127876	121237	7		
4	Bhangar - II	246700	127708	118981	11		
5	Bishnupur - 1	232376	118888	113462	26		
6	Bishnupur - II	214477	109731	104746	0		
7	Budge Budge - I	112947	57866	55081	0		
8	Budge Budge - II	192118	98939	93178	1		
9	Canning - 1	304704	155389	149304	11		
10	Canning - II	252622	128926	123695	1		
11	Diamond Harbour - I	155842	79814	76027	1		
12	Diamond Harbour - II	190796	97898	92891	7		
13	Falta	249488	127796	121690	2		
14	Gosaba	246682	126204	120478	0		
15	Jaynagar - 1	262336	135156	127176	4		
16	Jaymagar - II	251206	129082	122122	2		
17	Kakdwip	281502	144272	137226	4		
18	Kulpi	281597	144202	137392	3		
19	Kultali	228988	117775	111213	0		
20	Magrahat - 1	268747	138332	130411	4		
21	Magrahat - II	304702	157171	147520	11		
22	Mandirbazar	211706	109277	102425	4		
23	Mathurapur - I	194715	100072	94638	5		
24	Mathurapur - II	220068	113790	106277	1		
25	Namkhana	182728	93506	89221	1		
26	Patharpratima	331605	170081	161521	3		
27	Sagar	211993	109827	102165	1		
-28	Sonarpur	219981	112646	107330	5		
29	Thakurpukur Mahestala	176239	89422	86814	3		
30	Baruipur (M)	53191	26864	26321	6		
31	Budge Budge (M)	76858	39819	37039	0		
32	Diamond Harbour (M)	41798	21069	20729	0		
33	Jaynagar Mazilpur (M)	26031	13301	12730	0		
34	Maheshtala (M)	449423	231037	218379	7		
35	Pujali (M)	37963	18995	18065	3		
36	Rajpur Sonarpur (M)	423806	215976	207823	7		
	Total	8153176	4182582	3970418	176		

#### **Block and Municipality-wise Population 2011**

## 2.4 Rivers, Wetlands and Water Resources

#### A. Water Bodies:

The district's main rivers are all in its Sundarban zone. Sundarban starts from the midst of the Police Station: Kulpi, better known as Dampier – Hodges line, drawn in 1831. The rivers are Hooghly, the largest in the district, Matla, Vidyadhari, Raimangal, Haribhanga, Thakuran, Gosaba, Saptamukhi, besides them there are about 21 tributaries therein.

The district has numbers of river, the major rivers are:-

- Matla River
- Raimangal River
- Saptmukhi River
- Hooghly River
- Bidydhari River
- Thakuran River
- Piyali River

#### Matla River :

Matla River forms a wide estuary in and around the Sundarbans in South 24 Parganas district in the Indian state of West Bengal. The main stream of the Matla River is divided into two arms near Purandar. One passes through Kultali-Garanbose and then passes through the Sundarbans. The other passes through Basanti, Pathankhali, Surjyaberia, Masjidbati and then meets Bidyadhari River

#### **Raimangal River**

Raimangal River is a tidal estuarine river in and around the Sundarbans in South 24 Parganas district in the Indian state of West Bengal and Satkhira District in Bangladesh. The Ichamati breaks up into several distributaries below Hingalganj the chief of which are the Raimangal, Bidya, Jhilla, Kalindi and Jamuna. These fan out into wide estuaries in the Sundarbans. It forms the international boundary between India and Bangladesh for somedistance.

#### Saptamukhi River

Saptamukhi River is a tidal estuarine river in and around the Sundarbans in South 24 Parganas district in the Indian state of West Bengal. The Saptamukhi originates near Sultanpur and flows between Kulpi and Mathurapur blocks. It has a connection with the Muri Ganga River and Deogra Khal. It falls to the Bay of Bengal with a wide mouth after traversing about 80 kilometres (50 mi).

#### **Hooghly River**

The Hooghly River or the Bhāgirathi-Hooghly, called 'Ganga' traditionally, is an approximately 260 kilometres (160 mi) long distributary of the Ganges River in West Bengal, India. It splits from the Ganges as a canal in Murshidabad District at the Farakka Barrage. Hooghly river passes through Murshidabad, Nadia, Purba Bardhaman, Hooghly, Howrah, North 24 Paraganas, Kolkata, South 24 Paraganas.

#### **Bidyadhari River**

Bidyadhari River (also spelt Bidyadhari or simply called Bidya), is a river in the Indian state of West Bengal. It originates near Haringhata in Nadia district and then flows through Deganga, Habra and Barasat areas of North 24 Parganas before joining the Raimangal River in the Sundarbans. Eastern boundary of the district is demarcated by Bangladesh and Bidya & Matla River. Bidyadhari river, Matla river forms a wide estuary in and around the Sundarbans in South 24 Parganas district in the Indian state of West Bengal.

#### **Thakuran River**

Thakuran River (also called Jamira) is a tidal estuarine river that forms a wide estuary in and around the Sundarbans in South 24 Parganas district in the Indian state of West Bengal.

#### **Piyali** River

It originates near Jaynagar and has a number of connections with the Saptamukhi and forms the boundary between Mathurapur and Jaynagar blocks. Piyali River is a tidal estuarine river in and around the Sundarbans in South 24 Parganas district in the Indian state of West Bengal. The Piyali leaves the Bidyadhari River 14 kilometres (9 mi) below Bamanghata and flows south and south-west till it joins the Matla River about 32 kilometres (20 mi) below Canning. The Piyali links to the Matla through the Kultala gang which also links to the Thakuran

#### **B. Wetlands**

"Wetland" means an area of marsh, fen, peatland or water; whether natural or artificial, permanent or temporary, with water that is static or flowing, fresh, brackish or salt, including areas of marine water the depth of which at low tide does not exceed six meters, but does not include river channels, paddy fields, human-made water bodies/tanks specifically constructed for drinking water purposes and structures specifically constructed for aquaculture, salt production, recreation and irrigation purposes.

"Wetlands Complexes" means two or more ecologically and hydrologically contiguous wetlands and may include their connecting channels/ducts;

Wetlands are highly productive ecosystems which support rich biodiversity and provide a wide range of ecosystem services such as water storage, water purification, flood mitigation, erosion control, aquifer recharge, microclimate regulation, aesthetic enhancement of landscapes etc.

Many wetlands are threatened by reclamation and degradation through drainage and landfill, pollution (discharge of domestic and industrial effluents, disposal of solid wastes), hydrological alteration (water withdrawal and changes in inflow and outflow), over-exploitation of their natural resources resulting in loss of biodiversity and disruption in ecosystem services provided by wetlands.

#### East Kolkata Wetlands (EKW)

A Ramsar designated wetland of international importance, located in the eastern outskirts of Kolkata city covering a total area of 12.5 km2 (12,500 ha). It comprises large number of water bodies, sewage fed fish forms, agricultural lands and also some built up areas. Administratively, these wetlands are located in Kolkata municipal area and in the districts of North and South 24 Parganas.

Almost the majority of the land schedules under East Kolkata Wetlands fall under the blocks Kolkata (ATM), Bhangore-I, Bhangore-II and Sonarpur of this district, which are both ecologically sensitive and protected by the EKW Management Act, 2006.

These water bodies include man-made and as well as natural ponds. Of the total area of 12,500 ha, slightly less than half (~47%) is covered with water bodies, nearly 43% is fish/agriculture farming area, and the remaining 10% consists of built-up area (both rural and urban). These wetlands are unique and used to treat sewage generated here through pisciculture. There are various deep canals, which flow with very low velocity that bring sewage from the city, and circulate in the wetlands. These canals act as facultative lagoons, and while fish ponds act as maturation ponds for completing the sewage treatment. Solid waste also dumped here. So, these wetlands provide natural treatment for both sewage and solid waste, while providing benefits to the local people via fish farming. Outflow from fishponds flows naturally into streams, for further disposal into sea via natural drainage channels/rivers.

Besides providing the benefits of waste treatment and fish farming, wetlands has very rich biodiversity and is a waterfowl habitat. It is also known migratory birds. There are about 100 plant species recorded in and around the EKW. Several kinds of water hyacinths grow here, which also control land erosion. Area is known for paddy, coconut, vegetable cultivation. Fish species farmed in these sewages fed ponds include silver carp and tilapia. There are about 20 type of mammals and several reptiles in this area, which include: marsh mongoose, small Indian mongoose, Palm Civet, Small Indian Civet, Checkered keel back, smooth water snake, Buff striped keel back, and Bronze back tree snake.

However due to its location just outside Kolkata city and the neighbouring rapidly developing New Town area of Rajarhat, has put tremendous pressure on the existence and functioning of this wetland ecosystem. Government has set up a EKW Management Authority to regulate the activities in and around the EKW.

#### Sundarban Wetland

Sundarban Wetland is located within the largest mangrove forest in the world, the Sundarbans, that encompasses hundreds of islands and a maze of rivers, rivulets and creeks, in the delta of the Rivers Ganges and Brahmaputra on the Bay of Bengal in India and Bangladesh. The Indian Sundarban, covering the southwesternmost part of the delta, constitutes over 60% of the country's total mangrove forest area and includes 90% of Indian mangrove species. The mangrove forests protect the hinterland from storms, cyclones, tidal surges, and the seepage and intrusion of saltwater inland and into waterways. They serve as nurseries to shellfish and finfish and sustain the fisheries of the entire eastern coast. The Sundarban Tiger Reserve is situated within the Site and part of it has been declared a "critical tiger habitat" under national law and also a "Tiger Conservation Landscape" of global importance. The Sundarbans are the only mangrove habitat which supports a significant population of tigers, and they have unique aquatic hunting skills. The Site is also home to a large number of rare and globally threatened species such as the critically endangered northern river terrapin (Batagur baska), the endangered Irrawaddy dolphin (Orcaella brevirostris), and the vulnerable fishing cat (Prionailurus viverrinus). Two of the world's four horseshoe crab species, and eight of India's 12 species of kingfisher are also found here. The uniqueness of the habitat and its biodiversity, and the many tangible and intangible, local, regional and global services they provide, makes the Site's protection and management a conservation priority.

Source: rsis.ramsar.org

#### **Other Wetlands**

The District of South 24 Parganas is home to a large number of wetlands and water bodies. Ecologically, wetlands of South 24-Parganas District can be categorised as (i) freshwater wetlands and (ii) brackishwater wetlands located near estuary in the coastal region. The freshwater wetlands are rain water reserviors, flood plains, beels and boars which are characterised with sweet water without any trace of salinity. The brackishwater wetlands are categorised as saline water bodies viz., bheries, gheries, jalkars, fisheries etc., with salinity varying between 1 ppt and 30 ppt. The presence or absence of tidal effect in these water bodies and the distance of these wetlands from the sea or estuaries virtually determine the salinity and lead towards categorization of low, medium and high saline brackishwater wetlands. (Source: RECORDS OF THE ZOOLOGICAL SURVEY OF INDIA; WETLAND FAUNAL RESOURCES OF WEST BENGAL. I. NORTH AND SOUTH 24-PARGANAS DISTRICTS)

#### **c.** Water Resources:

The normal annual rainfall in the district is in the tune of 1535 - 1796 MM (2011). The ground water bearing acquifers are present in the district within quaternary and tertiary sediments and generally occur under confined condition in the depth

range of 75 to 360 metres with numerous alternation of clayee and sandy layers of varying thickness. Besides, rain water and ground water, artificial khals like Bhangar Khal, Kulpi Khals and SurjapurKhaland others are the other sources of water resources.

## 2.5 Coastal areas

The coast areas of the district stretches among the blocks Basanti, Canning – I, Canning-II, Diamond Harbour-I, Gosaba, Joynagar-II, Kakdwip, Kulpi, Kultali, Mathurapur-I, Mathurapur-II, Namkhana, Patharpratima, Sagar, which have long lines of CRZs within their boundaries.

The Sunderbans in the South-24 Parganas have an intricate coastline, clusters of deltas with interlinked channels, creeks, and estuaries. Deltaic regions are mostly clayey due to high deposit of sediments (8million tones/yr) through the Hooghly system. A clayey blanket covering gravels of sandstone, siltstone, and quartz indicate quaternary age of the area. A neotectonic and morphogenic tilt between 12th and 16th century resulted in an uplift of the western part of the Ganga towards the Padma and hastened the deltaic formation. Consequently, West Bengal does not receive the fertile alluvium as before and the terrain is not desalinated by river floods. The beaches and inlets, creeks, and mangrove swamps, mudflats, coastal dunes and sand flats are the characteristics of the area.

The most important climatic factor is the high frequency of violent cyclonic depressions (4-8ys) in the Bay of Bengal. The head of the funnel-shaped Bay of Bengal poses perhaps the most serious threat from surges driven by the storm waves reaching 5-8 m high.

The Hooghly system receives domestic, agricultural and industrial wastes containing cellulose, acids, alkalis, nitrogenous compounds, heavy metals, fly ash, phenol, sulphides and pesticide residues which adversely affect the fish and fish food organisms near the outfall regions. Matlah and other eastward estuaries receive Calcutta and suburban sewage with organic load, heavy metals, ammonia, and synthetic detergents flowing down through the Kulti and Bidyadhari estuaries. With the location of the oil reserves, the environment may be threatened by hydrocarbons and other pollutants also in the near future. Estuaries are dying for want of headwater flow and siltation, resulting in the formation of land masses and change in the water flow leading to soil erosion and landslides. Due to poor drainage facilities of the embanked islands, wetlands are common and are used for brackish water farming. The Midnapore coast provides favourable port facilities because of stable soil and approach roads. However, in the Sundarbans, unstable banks, intervening wetlands, silting of beds and changing topography do not permit permanent harbouring facilities.

In the coastal West Bengal, the problem of freshwater is fairly acute because of extensive abstraction from a depth of 700-1,000 mtr. The shallow salt water table often renders stored water in ditches and ponds brackish and the surface soil saline.

#### **Coastal Erosion**

Researchers from School of Oceanography, Jadavpur University undertook a time series analysis of the change in the shape, size and geomorphic features of the islands over a period of 32 years (1969-2001). The important observations

regarding the erosion accretion pattern of the island system can be summarized as follows:

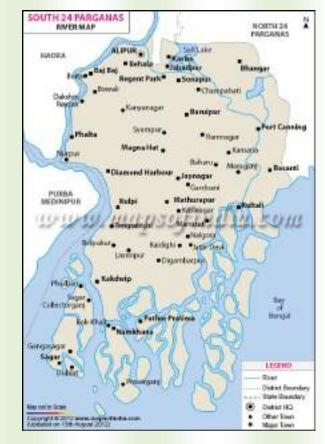
Total erosion over the 30 years' time span is estimated to be 162.879 sq.km. Few islands like Lohachara and Bedford (6.212 sq. km.) have already vanished from the map.

Erosion zones are most prominent among the 12 sea facing southern islands from Sagar to the west to Bhangaduni in the east. The southwestern corners of the islands are particularly susceptible to sustained erosion. Erosion is also seen along the sea facing shoreline that is oblique to the incoming waves.

The western banks of the inner islands are more vulnerable to erosion than the eastern banks and the rate of retreat of western banks is more severe. Accretion is localized in the inner estuaries particularly along eastern and northern margins and along the coasts of islands trending parallel to the incoming waves. The amount of land accretion over the past 30 years is estimated at 82.505 sq. km.

Within the island system, the Sagar island has suffered the bulk of erosion with an areal loss of 30 sq. km. with marginal accretion.

The net loss in land area in the eastern part of West Bengal coastal zone is probably due to erosion and/or submergence attributed to sea level rise consequent upon recent climate change and global warming. Therefore, in this sector of West Bengal coast coastal erosion is a key issue in coastal zone management.



## 2.6 Geology and Hydrogeology

South 24 Parganas district is located in the lower deltaic plain on the composite Gangetic Delta and is covered by the Quaternary sediments deposited by the Ganga and its tributaries. The top of the alluvium is clayee in nature with varying thickness of 15 to 75 m. Fine sand and silty-clay capping also occurs in small patches in the alluvium. Underlying the clay blankets occur a huge thickness of unconsolidated sediments composed of silt, fine to coarse grained sand and gravel with increasing thickness towards east and southeast. The gravel zone is underlain by another extensive clay zone at varying depths. There is a succession of Tertiary and Mesozoic formations within the depth range of 350 m to 4000 m. These geological horizons are sloping gently towards south-southeast. Other than this, no prominent rock and mineral formations are found in the project district.

In South 24 Parganas district, the ground water bearing aquifers are present within Quaternary and Tertiary sediments and generally occur under confined condition in the depth range of 75m to 360m with numerous alternations of clayee and sandy layers of varying thickness. The confined aquifers are divided into two groups, from north to extreme south. The upper one, usually in the depth span of 20m to 160m has a sandy gravel layer as a marker bed at its base which pinches out eastward. The ground water in general except at a few places occurring in this upper group of aquifers, is brackish to saline (chloride ranging from 1750 to 6300 ppm) and is not in use. The lower group of aquifer occurring in the depth range of 160 m to 360 m, is separated from the upper group by a thick impermeable sticky clay bed which is laterally extensive with varying thickness. The ground water occurring in this lower group of aquifer is generally fresh and is used extensively. Groundwater level lies from 1.70 mbgl to 6.00 mbgl during pre-monsoon period and from 0.50 m to 5.80 mbgl during post-monsoon period. Productive fresh water bearing zones are in depths ranging from 115 to 402 mbgl and are capable to yield 100 to 120 m<sup>3</sup>/h, with drawdown ranging from 2.3m to 16.5m. Transmissivity values range from 400 to 6500 m<sup>2</sup>/day and the Storativity values range from 0.0002 to 0.0015.

## 2.7 Groundwater Quality

Groundwater from unconfined aquifer except a few places is fresher within 60 mbgl than the deeper aquifers within 60 to 125 mbgl. Ground water from the unconfined aquifer is generally neutral to mildly alkaline with pH ranging from 7.2 to 8.1. Ground water in the western and central part of the district is primarily a Calcium-Magnesium-Bicarbonate type. The aquifer within the depth range of 150 mbgl in this area is generally marked by brackishness where chloride value ranges from 1750 to 6300 ppm. The deeper group of confined aquifer occurring within the depth range of 160 to 350 mbgl in the southern and south-eastern part of the district contain fresh water. The ground water is neutral to mildly alkaline with pH ranging from 7.4 to 8.1. Conductivity ranges from 714 to 2692  $\mu$ s/cm and the chloride value ranges from 14 to 596 ppm. In the coastal belt of this district the aquifers under semi confined to confined condition contain ground water with very high dissolved salts.

Arsenic content of groundwater has been found to be beyond permissible limit of 0.05 ppm in a number of localized patches in sporadic manner in 9 blocks-Baruipur, Sonarpur-Bhangar-I and II, Jaynagar-I, Bishnupur-I and II, Magrahat-II and Budge Budge-II in this district.

## 2.8 Soil

Soils in South 24 Parganas are mostly sandy loam and clay loam in texture and contain large percentage of silt and clay with good water holding capacity. Soils are highly fertile. Only in areas close to rivers, soils are sandy clay. As per US soil taxonomy soil type in the district are broadly classified in to three groups: Entisols comprises of mainly sandy loam which is found in the western corner of the district; Alfisols which are typically deltaic alluvium soils, are present central part of the district, and Aridisols which are saline and saline-alkali in nature are present in the southern part of the district.



Source: NBSS & LUP Regional Centre, Calcanta

### 2.9 Forests and Mangroves

The district has forest coverage of 4,220 Sq KM (Reserved: 4,177 Sq KM, Protected: 42 Sq KM and Unclassed: 1 Sq KM). The deep dense forest, the murmur of the sparking rivulets, various species of local and other migratory birds as Tern, Kingfisher, Heron, Cormorant, Egret, Seagull, White Bellied Sea Eagle, Whimprel, Black Tailed Godwit, Little Stint, Sandpiper, Golden Plover, Pintail, White-eyed Pochard, Dalmetion Pelican, Ospery, Shaheen Falcon, Lesser Adjutent Strok & Estuarine Crocodiles basking in the wintry sunshine, Chinese Pangolin, Spotted and Axis Deer, Wild Boar, Rhesus Monkey, Leopard Cat, Indian Fishing Cat, Common Yellow Water Moniter, Marine Indian Soft/ Flap shelled Olive Ridley Turtles, Gigantic Dolphin, Hard shelled Batagur, Terrapin, Pythons, King Kobra, various type of lizards and the feeling of emancipation in the lap of nature will certainly touch your mind.

The inaccessibility of Sunderbans (declared as a Tiger Reserve in 1973) is its biggest attraction and in the mystery-shrouded **Pirkhali**, **Gazikhali**, **ChoraGanjikhali**, **DeolBharani**, **Bhagaban Bharani**, **Panchamukhani** and **Sunarkhari**one may have a glimpse of that awful beauty- A Born Man Eater- The Royal Bengal Tiger. One may also ascend the watch tower of **Sajnekhali**, **Sudhanyakhali**, **Do-Baanki**, **Marichjhapi**, **Burir Dabri** and **Netidhopani** overlooking an untamed forestscape and enjoy sights and sounds of nature resplendent in her pristine virginal beauty.

#### A. Sundarban Mangroves

This eco-region on the coast forms the seaward fringe of the delta and is the world's largest mangrove ecosystem, with 20,400 sq. km. (7,900 sq. mi.) of area covered. The dominant mangrove species Heritiera fomes is locally known as sundri or sundari from which the name of the forest had probably been derived. Twenty six of the fifty broad mangrove types found in the world grow well in the Sundarbans. Amongst them Avicennia spp., Xylocarpus mekongensis, Xylocarpus Granatum, Sonneratia apetala, Bruguiera gymnorrhiza, Ceriops decandra, Aegiceras corniculatum, Rhizophora mucronata are worth mentioning. The commonly identifiable vegetation that grow in the dense mangrove forests at the Sundarbans are salt water mixed forest, mangrove scrub, brackish water mixed forest, littoral forest, wet forest and wet alluvial grass forests. It may be mentioned here that the core area of the Sundarbans National Park was created by World Wildlife Fund's **'Project Tiger'** in the year 1984. In 1989, UNESCO upgraded the Park and some of the surrounding region to the status of **'World Heritage Site'** upon following considerations:

- 1. This is the only Mangrove Tiger Land on the Globe.
- 2. This is the largest Estuarine Delta in the world.
- 3. This has largest species of Mangroves in one area.
- 4. This is the last Great Coastal Wetland left in the world.
- 5. This has largest number of Royal Bengal Tigers in the world.
- 6. This has largest Species of Estuarine Crocodiles in the world.

#### Sundarban Biosphere Reserve

It consists of following zones:

**Core Zone** (protected site for conserving biological diversity and undertaking nondestructive research and other low-impact uses like education etc.,);

**Buffer Zone** (surrounding or adjoining the Core Zone, and is used for activities compatible with sound ecological practices); and

**Transition Area** (contain a variety of agricultural activities, settlements and other uses and in which local communities, management agencies, scientists, NGOs and other stakeholders work together to manage and develop the Area's resources).

Biosphere reserves are managed under the existing forest, wildlife and environmental related laws as applicable, and there are no other specific regulations.

#### B. Flora and Fauna :

In the year 1984, the district of South Twenty Four Parganas became home to Sundarbans National Park covering an area of 1,330 sq. km. (513.5 sq. mi.). It shares the park with North Twenty Four Parganas district and is also the home to four wildlife sanctuaries: Haliday Island, Lothian Island, Narendrapur, and Sajnekhali.

#### <u>Flora</u>

It is easily understood that from the above discussion that this area is rich in flora. Practically the whole district is covered with mature and active parts of Gangetic Delta. The southern plains surround the mature delta, the Sundarbans surrounds the active parts of Gangetic Delta. In the mature delta, cultivated crops have replaced the natural cover. Various kinds of vegetables, cereals, pulses, fibre plants, oil seed crops and other food accessories are found in the region. Rice is the most important cereal of the district. Exotic varieties of fruit trees, bamboo groves, flowers and scrubs are also found. In a comprehensive study performed by David Prain in 1903 it is seen that Sundarbans have a total of 245 genera and 334 plant species. The Sundarbans flora is characterised by the abundance of Sundari (Heritiera fomes), gewa (Excoecaria agallocha), goran (Ceriops decandra) and keora (Sonneratia apetala) all of which occur prominently throughout the area. There is abundance of dhundul or passur (Xylocarpus granatum) and kankra (Bruguiera gymnorrhiza) though distribution is discontinuous. Among palms, Poresia coaractata, Myriostachya wightiana and golpata (Nypa fruticans), and among grasses spear grass (Imperata cylindrica) and khagra (Phragmites karka) are well distributed.

#### <u>Fauna</u>

The Sundarbans provides a unique ecosystem and a rich wildlife habitat. According to the latest Tiger Census, the Sundarbans have about 270 tigers. But the encouraging fact is that the number of this endangered species is increasing. The Royal Bengal Tiger of Sundarban is one of the most majestic animals of the world. The Royal Bengal Tiger is designated as the National Animal of India. This majestic animal requires about 5 to 10 sq. km. area to roam around and 7.5 kg. of meat every day. About 17.5 per cent of the tiger's food comes from aquatic source. Tigers even are able to swim across the rivers. Sometimes the tigers enter the village locality and cattle become their easy prey. Often wood cutters, fishermen and honey collectors become the prey of tigers though only around 5 percent of the tigers are man eaters. Apart from tiger, there is much more world life. Most importantly, mangroves are a transition from the marine to freshwater and terrestrial systems and provide critical habitat for numerous species of small fish, crabs, shrimps and other crustaceans that adapt to feed and shelter, and reproduce among the tangled mass of roots, known as pneumatophores, which grow upward from the anaerobic mud to get the supply of oxygen. Animals like leopard (Panthera pardus fusca) and several other smaller predators such as the jungle cats (Felis chaus), fishing cats (Prionailurus viverrinus) and leopard cats (Prionailurus bengalensis) are also found in this jungle. Also chital deer (axis axis), Indian muntjacs (Muntiacus muntjak), wild boars (Sus scrofa), rhesus macaque (Macaca mulatta) and about 30,000 spotted deer are found in the area. Sundarbans supports diverse biological resources which include at least 150 species of commercially important fish, 270 species of birds, 42 species of mammals, 35 reptiles and 8 amphibian species. This region is an important wintering area for migrant water birds also and is an area suitable for watching and studying avifauna. Some of the reptiles are predators too, including two species of crocodiles, the saltwater crocodile (Crocodylus porosus) and mugger crocodile (Crocodylus palustris), as well as the gharial (Gavialis gangeticus) and the water monitor lizards (Varanus salvator), all of which hunt on both land and water. Sharks and the Gangetic dolphins (Platanista gangetica) roam the waterways.

#### <u>Avifauna</u>

Sundarbans is the home of 170 species of bird life including the endemic brownwinged kingfishers (Pelargopsis amauroptera) and the globally threatened lesser adjutants (Leptoptilos javanicus) and masked finfoots (Heliopais personata) and birds of prey such as the ospreys (Pandion haliaetus), white-bellied sea eagles (Haliaeetus leucogaster) and grey-headed fish eagles (Ichthyophaga ichthyaetus). Other noteworthy birds found in this area are open billed storks, black-headed ibis, water hens, coots, pheasant-tailed jacanas, pariah kites, brahminy kites, marsh harriers, swamp partridges, red jungle fowls, spotted doves, common mynahs, jungle crows, jungle babblers, cotton teals, herring gulls, caspian terns, gray herons, brahminy ducks, spotbilled pelicans, great egrets, night herons, common snipes, wood sandpipers, green pigeons, rose-ringed parakeets, paradise flycatchers, cormorants, white-bellied sea eagles, seagulls, common kingfishers, peregrine falcons, woodpeckers, whimbrels, black-tailed godwits, little stints, eastern knots, curlews, golden plovers, pintails, white-eyed pochards, lesser whistling ducks etc.

#### <u>Aqua fauna</u>

Regarding the aqua fauna of the region, silver carp, barb, river eels, starfish, king crab, fiddler crab, hermit crab, prawn, shrimps, Gangetic dolphins, skipping frogs, common toads and tree frogs are found in abundance. One particularly interesting fish is the mudskipper, a gobioid that climbs out of the water into mudflats and even climbs trees.

#### **Reptiles**

An excellent number of reptiles are also found in Sundarbans. Some of the common ones are olive ridley turtles, sea snakes, dog faced water snakes, green turtles, estuarine crocodiles, chameleons, king cobras, salvator lizards, hard shelled batgun terrapins, Russels vipers, mouse gekkos, monitor lizards, curviers, hawks bill turtles, pythons, common kraits, green vine snake, checkered keelbacks and rat snakes. The river terrapin (Batagur baska), Indian flap-shelled turtles (Lissemys punctata), peacock soft- shelled turtles (Trionyx hurum), yellow monitors (Varanus flavescens), water monitors (Varanus salvator) and Indian pythons (Python molurus) are some of the resident species.

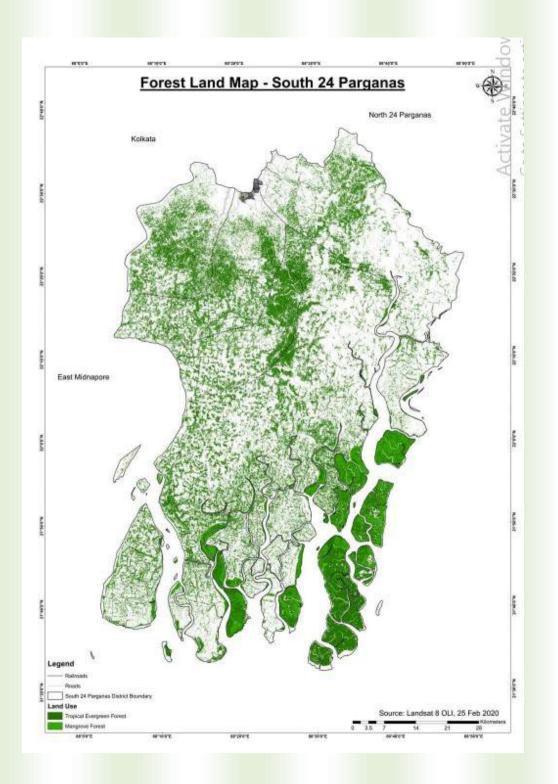


Salt Water Crocodile

#### **Honey Collection**

It will not be out of place to say a little about the honey collection of Sundarbans. Around 20,000 kg. of honey is collected every year from forests of Sundarbans. Mostly people from the Kultali, Joynagar, Basanti, Gosaba and Canning areas are engaged in honey collections. The number of honey collectors has dwindled from around 1,500 a few years back to around 700 in 2007. Between 1985-2004, about 75 honey collectors were killed by tigers in the forests. Now all honey collectors are insured for Rs. 50,000. The Forest Department has also intensified vigilance on honey collection period. The Range Officers and Guards are on full alert and therefore no deaths have been reported since 2004.

Source : DISTRICT CENSUS HANDBOOK SOUTH TWENTY FOUR PARGANAS, 2011



## 2.10 Topography, Physiography and Land use

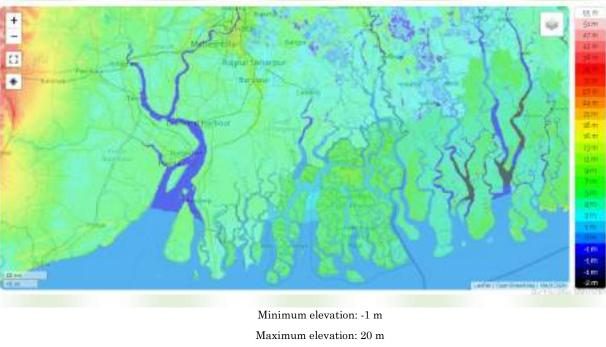
Topography of the districts is plain, gently sloping and altitude ranges from 1 meter (m) to 14 m above mean sea level (MSL). Being a deltaic district, major physiographic units are: natural levee areas, swamps area and older flood plain. Climate is humid and subtropical, characterized by a hot and dry summer from March to May/June, a south-west monsoon season from June to September, a pleasant postmonsoon from October to November and a cool winter from December to February.

Two distinct physiographic zones are discernible in the terrain presently known as South 24 Parganas. The northern part of the district bordering Kolkata and North 24 Parganas belongs to what is known as the Marine-riverine Delta. In the sub-recent geological period, the sea receded southwards. As a result, a large area as plain land of very low altitude covered with fine clay of variable thickness and subjected to tidal ingresses got exposed. This required the then existing rivers to extend their courses to meet the receded sea. The recession of the sea face was due to upliftment of the basement complex. To regain their profiles of equilibrium, the earlier river channels started getting exhumed afresh. However, the deepening of the channels proceeded faster along the course of the Padma river, because of higher volume of water flow, than its western distributaries. Land building activity through these fluvial channels further south also dwindled away. This became pronounced in the early decades of the current century. As a consequence, the physiographic zone under discussion continues to experience the joint impacts of fluvial and marine geomorphological processes, since the rate of land building by the rivers declined. All rivers in this zone experience tidal surges. Presently this exposed continental shelf is getting covered by sediments carried by tidal inflows as well as by the rivers. These are forms of sediments brought by the tides and the rivers. The tracts between the river channels continued to contain brackish water wetlands until filled up by sediments arriving through the collapse of the natural levees. Such collapses take place periodically as the channel beds rise due to confined sedimentation. Man-made flood jacketing embankments laid close to the tidal channels also collapse periodically with every reduction of the channel cross section. The inflowing sediments through the collapsed structures fill up the depressions containing the brackish water wetlands. This process is now manifesting with many parts of the Wetland of the North Eastern part of the district of South 24 Parganas. Some parts of this wetland are still preserved to raise fish. But these are gradually changing their brackish nature. Filling up of the inter-fluvial brackish water wetland progressed more extensively in the northern part of this physiographic zone than in the south. The reason is easy to comprehend. Sedimentation from flowing water happens faster with the reduction of water velocity. In the southern part of the District of South 24 Parganas, the Marine Delta zone is formed of inter-lacing tidal channels. The source of sedimentation is the tidal influx, which is scouring the shallow continental shelf. On the sea face, sand dunes have formed. Under normal circumstance, the sediments get deposited between the inter-lacing river channels. But this condition has been largely altered by human action. To expand agriculture on this newly forming land mass, embankments have been created along the banks of the channels to prevent incursions of saline tidal water. These embankments enclose a tract to permit cultivation of rice with the help of rain water. As a result, features of the geomorphic processes have been altered. In the first instance, sedimentation has been confined within the river channels. This is raising the levels of the river beds, requiring periodic strengthening of the enclosing embankments. Once the embankment collapses, tidal incursions extend into the protected agricultural land and expand the area under sediment accumulation. Until such disasters happen, the agricultural fields lose their nutrients. The accumulated rain water enhances leaching process. When the water is drained out during low tide, loss of nutrients also happens. Rains constitute the major source of potable water. The non-saline aquifers occur at great depth, which is expensive to tap for the generally poor farmers. Shallow tube-wells accelerate the penetration of saline prisms into the so exploited sweet water aquifers. This remains one of the most important reasons behind the backwardness of agriculture of the district. For a vast part of the district, the sources of non-saline water required for irrigation are few and very expensive to tap making agriculture mostly monsoon dependent. Most parts of this zone have been brought under agriculture by destroying the mangrove vegetation. In the south-eastern part of this zone, some of the mangroves have been preserved, which has been declared as a Bio-sphere Reserve and is used for preserving tigers.

The district of South 24 Parganas can be divided into two distinct agro-ecological zones. The northern part of the district belongs to the hot moist sub-humid agroecological sub region. The soils have been formed from the alluvium deposited by Ganga and its tributaries and sub tributaries. The soils are intensively cultivated for rice, potato and oilseed crops. Frequent inundation of low lying areas result in stagnation of water for certain times of the year. Besides, flood hazards also affect the normal dry land crop yields. The soils of this sub-region have high nutrient content and mineral resource with a high potential for a large variety of agricultural and horticultural crops. The coastal parts of the districts of South 24 Parganas comprising mostly Sundarban areas belong to moist sub-humid agro-ecological sub-region. The alluvium deposited by the rivers have gradually developed into deep, fine loamy to fine textured soils, by and large salt impregnated due to tidal flow of sea water through creeks and sub-tributaries. These soils are imperfectly to poorly drained with moderate to very high salinity hazards. The soils remain wet and saline for considerable period of the year and are suitable particularly for salt resistant crops.

As per the land utilization statistics (2010-2011) around 44.94 % of the land reported belong to forest, 37.78 % is under cultivation, 15.11% is used for non – agricultural purpose. The scenario of cultivation is as the following:

Sl.	Area	Hectare
a)	Cultivate Area	4,06,215
b)	Area under Forest	1,70,580
c)	Area under Barren and uncultivable land	845
d)	Area under permanent pastures	5,445
e)	Area under Culturable Waste land	2,924
f)	Area under Misc. Tree Crops & Groves	8,427
g)	Fallow land other than current fallows	87
h)	Area under current fallow	13,299
i)	Net Cropped Area	3,93,465
j)	Area under more than one Crop	1,60,217
k)	Area under more than Double Crop	1,890
1)	Gross Cropped Area	5,55,572
m)	Cropping Intensity	141.20%



South 24 Parganas topographic map, elevation, relief Map

Average elevation: 3 m

## 2.11Industrial Development

Owing to various natural and man-made factors, industrial development in the district is very limited. Due to presence of large tracts of forest lands, numerous rivers, streams, creeks etc., much of the areas is not accessible to industrial development. Small scale household and cottage industries such as jute, handlooms, manufacturing cutlery, pottery, agricultural based industries, are in the district. There are a small number of large scale industrial units (dealing in food, chemical, engineering and ship building) in the district. Located in the vast delta with number rivers, streams, creeks etc., land suitable for agriculture is also limited. District comprises area with nonsaline soils and with saline (coastal) soils of tidal origin. Non-saline soils are very fertile and rich with nutrient, and are very good for agriculture with abundance of water availability, while the coastal soils are not suitable for agriculture. As per the land use statistics, 38% of the area is under cultivation. Paddy is the main crop, and other include pulses, potato and cash crop Jute. Fishery is an important economic activity in the district. Due to presence of both fresh water and saline water bodies, fresh water and well as saline water fishing is practiced in the district, and a significant number of families depend on this activity for their livelihood.

Sl.No	Name of the Unit
1	Down Stream Units of HPL (10Units)
2	Gontermann-PipersIndia Ltd.
3	Kohinoor Paper& Newsprint
4	W.B green EnergyDev. Corpn.Ltd.
5	JuteMills(6 units)
6	K.H.leather Industries, Bantala,24Pg(S)
7	Mr. NissatSakeel & Md. Sakeel,Bantala
8	Paymental Tanniries, bantala
9	S.M enterprises, Bantala

#### a. List of the Major Industries in 24 Parganas (South) & nearby Area

10	Seosankar Das&B.Ram,Bantala
11	SipShing Tannery, Bantala
12	WelcomeLeather, Bantala

#### b. Medium Scale Industries

Sl.No	Name of the Unit
1	NKB ExtrusionsPvt.Ltd
2	AnubhabBiotech Pvt.Ltd.
3	ExodusFuturaKnitPvt. Ltd.
4	BonnieExports
5	Leader Health CarePvt. Ltd.
6	Bhawani Poly Pack Pvt.Ltd.
7	LeMartina Bio GeneticsPvt.Ltd.

#### c. Major Exportable Items

Leather products, Jute Diversified products, Hosiery and Garments, Plastic products, Machinery & Parts.

#### d. Potential Areas of Service Industry

Baruipur, Falta, Canning, Sonarpur, Garia, Joka, BudgeBudge, Diamond Harbour

#### e. Potential of New MSMEs

MSE units cater a wide range of industries. These include plastic and moulded products, mustard oil, wheat grinding, readymade garments, machine tools, corrugated paper, ball point pen refill, hydraulic equipment, electrical signalling equipment, ceramic tiles, refuelling of industrial gases, detergent powder, fabrication work, chemical equipment & system, ayurvedic medicine and unani medicine, glass products, plastic granules, electrical light fittings, leather goods, leather shoe upper, cotton cloth knitted, thinner, computer stationery, ice block, spice, fibreglass, phenyl, pharmaceutical products, paints liquid soap, lead ingot, coconut shell powder, tamarind seed powder, jute sticks. Apart from these products, there are some items which are 100percent exported manufactured by SSI units at Falta Special Economic Zone. These items cover base paper, tissue paper, cut paper, cutting tools, garage equipments, builder hardware, zinc base alloy, jute & plastic waste composites, nipple tripped gloves, etc. Export through Falta Economic Zone.

## 2.12 Mining Activity

There is no Major Mining Activity in the district at present. Productions of Major Mining Minerals are insignificant. Minor Minerals like **Silt Brick Earth** is mostly considered as mining activity.

Silt Earth Brick manufacturing process in West Bengal was started in way back 200 years ago during English regime. Way back since 1936, mostly Silt collection ponds are recorded as 'IT-KHOLA" on ROR (Right of Record) i.e. in revenue record of W.B Govt. till date.

Presently 343 such Brick Manufacturing units are operating in the district but about 51 Nos, are authorised by L&LR Department as on date.

## 2.13Climate

The climate of the district is humid and subtropical, characterized by a hot and dry summer from March to May/June, a south-west monsoon season from June to September, a pleasant post-monsoon from October to November and a cool winter from December to February. Majority of the rain is received during the south-west monsoon, from late June to September end. It also receives pre-monsoon torrential rains in summers between March and May. Average annual rainfall of South 24 Parganas district is 1663mm. Maximum and Minimum average temperature registered in the project district is 41°C and 10°C. Relative annual humidity in the district is lies from 71% to 85%.

It may be noted that the skies are moderately clouded in May, heavily clouded in monsoon season and clear or lightly clouded during rest of the year. Winds are generally stronger in Sundarbans and its surroundings. Nor'westers from March to May and the Bay cyclones during the monsoon ravage the land every year.

#### **Climate change & Sea Level Rise**

Global climatic change induced by high concentration of carbon dioxide in the atmosphere that includes warmer climate, melting of glaciers, sea level rise, increase in incidences of tropical cyclonic storms, etc. are issues particularly relevant to Sundarban and other coastal areas of West Bengal. Amongst these, sea-level rise is the greatest threat and challenge for sustainable adaptation within such area. A 45 cm rise in global sea levels would lead to the destruction of 75 percent of the Sundarban mangroves. Along with global sea level rise, there is a continuous natural subsidence in the Sundarban, causing a rise of about 2.2 mm per year. The resulting net rise rate is estimated at 3.1 mm per year at Sagar. The consequences in terms of flooding of lowlying deltas, retreat of shorelines, salinitisation and acidification of soils, and changes in the water table raise serious concerns for the well-being of the local population. Additional sources of stress, not related to climate change, include the diversion of upstream freshwater inflow of the Ganges by the Farraka Barrage in India since 1974 to alleviate the rapid siltation in the port of Kolkata. Jointly, the sea level rise and lower freshwater flow in winter will also result in increased salinity in the area, threatening the conservation of the Sundarban mangroves. The issues of climate change, therefore, constitute one of the major challenges of the 21st century and call for an integrated approach to issues of environmental preservation and sustainable development.

## **CHAPTER - 3**

## **Waste Management Plan**

## 3.1 Solid waste Management

Solid Waste Management may be defined as the discipline associated with the control of generation, collection, storage, transfer and transport, processing and disposal of solid wastes in a manner that is in accord with the best principles of public health, economics, engineering, conservation, aesthetics and other environmental considerations.

The most commonly recognized methods for the final disposal of solid wastes are:

Dumping on land

Dumping in water

Ploughing into the soil

Incineration

#### **Municipal Solid Waste**

Municipal Solid Waste consists of household wastes, market wastes, construction and demolition debris, sanitation residues, drain silt, waste from streets, etc. With rapid urbanization, rising population and change in lifestyle as well as food habits, the amount of MSW has been increasing rapidly. Moreover, its composition ratio is also changing. Over the last few years, the consumer market has grown rapidly leading to products being packed in cans, aluminium foils, plastics and other such nonbiodegradable items that cause incalculable harm to the environment.

The Ministry of Environment, Forest & Climate Change, Govt. of India has notified SWM Rules 2016. As per these rules, the role of local body has been specified in Rule 15 of SWM 2016, and as per Rule 16 of the said Rules the State Pollution Control Board shall enforce these Rules through local bodies in respective jurisdiction.

#### A. Current status related to Solid Waste Management

In South 24 Parganas District, there are 7 (Seven) ULBs, and 312Gram Panchayats. The Seven ULBs on an average generates about 510Metric Tonnes of solid wastes per day. The quantities of waste are alsogrowing with each passing year.

The sanitation campaign "Mission Nirmal Bangla", otherwise known as "Amar Shouchagar", and its unprecedented success has been based on SHACS (Sanitation & Hygiene Advocacy & Communication Strategy) which was jointly developed by the WB State Government and UNICEF. The scenario of Solid Waste Management of South 24 Parganas is given below:

Urban Local bodies Name of Municipality	No of Wards	No of Households	Population	Solid Waste Generated per day (MT)
Baruipur	17	16719	53128	17
Budge-Budge	20	14738	76858	40
Diamond Harbour	16	17423	57892	19.2
Jaynagar-Majilpur	14	9683	37306	14
Maheshtala	35	160082	511331	226
Pujali	16	10500	38030	3.2
Rajpur Sonarpur	35	172945	587450	417.83

Municipaliti es (Nagar Palika)	Total SW generated (TonnesPer Day)	Per capita per day solid waste generati on (gm/day)	Percent age distribu tion of dry and wet solid waste	No. of Househ old	Door- to-door collectio n of MSW	Collection efficiency for solid waste generated in ULBs (%)	Segreg ated waste transp ortatio n by ULBs	Num ber of sanit ary landfi lls	Minimum land requiremen t (in acres) for waste processing and disposal
Baruipur	17	319.98	65/35	16719	Yes	88.2	Yes	0	Assessment going on
Budge- Budge	40	520.44	70/30	14738	Yes	100	Yes	8	Assessment going on
Diamond Harbour	19.2	327.2 <mark>7</mark>	40/60	17423	Yes	76.5	Yes	0	Assessment going on
Jainagar- Mazilpore	14	375	36/64	9683	Yes	100.0	Yes	1	Presently 2.97 acres of land is available for waste processing
Maheshtala	226	450	65/35	160082	Yes	88	Yes	0	Assessment going on
Pujali	15.6	86.25	58/42	10500	Yes	125	No	0	Assessment going on
Rajpur Sonarpur	417.83	550	60/40	172945	Yes	92	Yes	1	Assessment going on

## Ganga Adjacent Gram Panchayats

- 1. ODF sustainability maintained at 49 Ganga Adjacent Gram Panchayat.
- 2. IEC activity done at all Ganga Adjacent Gram Panchayat
- 3. DPR prepared and approved by SLSSC for Solid Waste Management at 18 Ganga Adjacent Gram Panchayat.
- 4. Quantity of solid waste generated per HH/ day (in Kg) (av.)- 1 k.g
- 5. No. of household where segregation is done- 6187 household
- 6. No. of household where composting is done at household level- 530 household
- 7. No. of household where bio waste managed by feeding domestic animals-6129 household
- 8. Central Processing Unit Constructed -14 Gram Panchayat
- 9. Central Processing Unit functional 9 Gram Panchayat
- 10. No. of trained personnel engaged- 22
- 11. No. of vehicles (tri cycle, e-rickshaw etc) deployed- 13
- 12. No. of households wherefrom solid waste is collected at 4 unit- 3947 kg
- 13. Total quantity of biodegradable waste collected at 4 unit- 670 kg
- 14. Total quantity of non-biodegradable waste collected (Kg/ week) at 4 unit 384 kg/week

15. Total quantity of compost produced (Kg/ month) at 4 unit- 6450 Kg/month

16. Income/ Revenue earned (per month)-Rs52000.00 Per month

#### Non Ganga Adjacent Gram Panchayats

- 1. ODF sustainability maintained at 261 Non Ganga Adjacent Gram Panchayat.
- 2. IEC activity done at all Non Ganga Adjacent Gram Panchayat
- 3. DPR prepared and approved by SLSSC for Solid Waste Management at 30 Non Ganga Adjacent Gram Panchayat.
- 4. Quantity of solid waste generated per HH/ day (in Kg) (av.)- 1 k.g
- 5. No. of household where segregation is done- 12600 household.
- 6. No. of household where composting is done at household level- 6300 household.
- 7. No. of household where bio waste managed by feeding domestic animals-12277 household.
- 8. Central Processing Unit Constructed 30 Gram Panchayat
- 9. Central Processing Unit functional 26 Gram Panchayat
- 10. No. of trained personnel engaged- 104
- 11. No. of vehicles (tri cycle, e-rickshaw etc) deployed- 90
- 12. No. of households wherefrom solid waste is collected at 26 unit- 25597 kg
- 13. Total quantity of biodegradable waste collected at 26 unit- 17917 kg/ week
- 14. Total quantity of non-biodegradable waste collected (Kg/ week) at 2 unit 7680 kg/week
- 15. Total quantity of compost produced (Kg/ month) at 26 unit- 15010 Kg/month
- 16. Income/ Revenue earned (per month)-Rs 1,20,008.00 Per month

## **B. Identification of Gaps and Action plan for Solid Waste** Management

Managemen	nt			
Action points For villages / blocks/ town municipalities / City corporations	Identification of gap	Action Plan	Respo nsible agenci es	Timeline for completio n of action plan
1. Segregation			1	
Segregation of waste at source	Waste segregation at source is being done by the ULBs but with variable success rates. There are constraints of manpower and infrastructure in some ULBs.	In accordance with the SWM Rules, 2016, to achieve 100% segregation of waste at source in all ULBs more public awareness is needed. SWM infrastructure including collection vehicles, manpower etc. need to be improved.	ULB	31.03.2025
2. Sweeping				
Manual Sweeping	Manual sweeping is done by majority of the ULCs regularly.	Performance and road coverage need to be improved.	ULB	Continuous
Mechanical Road Sweeping & Collection	Not Achieved in any ULB	Allocation of fund for Mechanical Road Sweeping & Collection system.	ULB/ UDMA	31.03.2025
3. Waste collection	n			
100% collection of solid waste	Solid Wastes are being collected by all ULBs with 90-100% success rate.	SWM infrastructure including collection vehicles, manpower etc. need to be increased. EO of ULBs will time to time monitor/review the performance.	ULB	Continuous
Arrangement for door to door collection	Being done by all ULBs at present, fully or partially with variable success rate.	Infrastructure for 100% area coverage needs to be created. Collection arrangement, segregation and IEC need to be reviewed by EO regularly.	ULB	Continuous
Waste Collection trolleys with separate compartments	Trolleys and Tricycles with separate compartments are available in some ULBs. There are more requirements and need for maintenance.	Number of waste collection Trolleys with separate compartments need to be increased.	ULB	Continuous
Mini Collection Trucks with separate compartments	Collection Trucks / FOTs operated by authorized agencies are available in all ULBs except Pujali.	More Waste collection trucks with separate compartments need to be introduced in all ULBs as per increasing requirement.	ULB, SUDA	Continuous
Waste Deposition centres (for domestic hazardous wastes)	Maheshtala, Pujali and Baruipur do not have deposition centre.	Need to set up at all localities	ULB	Medium Term
4. Waste transpor	t			
Review existing infrastructure for waste Transport.	Augmentation of Infrastructure required. More battery operated vehicles, staff training and better route planning required.	Logistic infrastructure to be made sufficient as per requirement. Staff of ULB's to be trained properly for sustainable SWM. Effective Route planning required for widerarea coverage.	ULB	Medium Term

		The required number of Bulk		
Bulk Waste Trucks	Rajpur Sonarpur has 35 no.s. Not used by other ULBs	Waste Trucks needs to be assessed and deployed as per requirement.	ULB	Mid Term
Waste Transfer points	At multiple locations at ULBs except Pujali and Baruipur.	Waste recovery, recycling and other scientific methods of waste management need to be incorporated at Waste Transfer Points.	ULB	Medium Term
5. Waste Treatmen	nt and Disposal			
Wet-waste Management: On- site composting by bulk waste generators (Authority may decide on requirement as per Rules)	Total 4 nos of Bulk waste generators are instructed for their wet SH on-site composting at Maheshtala and one Bulk waste generator at Rajpur Sonarpur.	Notice , seminar and IEC will be arranged	ULB/ Bulk waste generat or	Immediate
Wet-waste Management: Facility(ies) for central Biomethanation / Composting of wets waste	Composting of wet Waste and Biomethanation partially done by Joynagar Majilpur. Wet waste processed in dumping site on temporary CPU at Diamond Harbour. Vermi composting chambers installed at Maheshtala. Lack of infrastructure or Agency is major constraint.	Functioning of agencies deployed need to be enhanced.	ULBs /SUDA/ WBPC B	Ongoing - Immediate
Dry-Waste Management: Material Recovery for dry-waste fraction	Lack of agencies to collect the different types of segregated dry waste. Agencies deployed by SUDA need to start functioning.	Functioning of agencies deployed need to be enhanced.	ULBs /SUDA/ WBPC B	Immediate
Disposal of inert and non-recyclable wastes: Sanitary Landfill	Not available except Maheshtala	Joynagar Majilpur has plans.	ULB	Mid Term Plan
Remediation of historic / legacy dumpsite	Legacy dump site taken up by KMDA. Cleared at Budge Budge, Joynagar Majilpur, Maheshtala.	Work ongoing/ to be done at Rajpur Sonarpur and Diamond Harbour	SUDA	Immediate
Involvement of NGOs	None	Expert NGOs to be engaged by all ULBs, primary work has been taken up by SUDA	ULB/S UDA	Immediate
EPR of Producers: Linkage with Producers / Brand Owners	Not yet started	Notice, seminar and IEC to be arranged	ULB	Mid Term Plan
Authorization of Waste Pickers	Done at Joynagar Majilpur, Rajpur Sonarpur and Maheshtala	At Planning level in other ULBs	ULB	Ongoing - Immediate
Preparation of own by-laws to comply with SWM Rules 2016	Prepared by Rajpur Sonarpur, Baruipur, Maheshtala, Budgebudge, Joynagar Majilpur and Diamond Harbour.	To be done by Pujali	ULB	Immediate

## **3.2 Plastic Waste Management**

Plastic waste to be managed in accordance with the Plastic Waste Management (Amendment)Rules,2018withanemphasis on the 3RprinciplesofReduce,Reuseand Recycle; ULBs will manage the Plastic Waste generated under the irrespective jurisdiction

whilePHEwillmanageplasticwasteinrespectofruralareasasperproposalbeingprepared for engagement of GP wise vendor for Plastic Waste collection.

#### A. Current status related to Plastic Waste Management

The ULBs on an average generates about 21Metric Tonnes of Plastic Waste (PW) per day. It has been observed that disposal of plastic waste is a serious concern due to improper collection and segregation system. A very small amount of total plastic waste is effectively recycled; the remaining plastic is sent to landfills etc.

Urban Local bodies (Municipalities)	Estimated quantity of plastic waste per day (MT/day)		
Baruipur	7		
Budge-Budge	5		
Diamond Harbour	6		
Jainagar-Mazilpore	3		
Maheshtala	5		
Pujali	5		
Rajpur Sonarpore	0.14		

#### **B. Identification of gaps and Action plan for Plastic Wastes**

Action points For villages / blocks/ town municipalities / City corporations	Identification of gap	Action plan	Agenc ies respo nsible	Target time for complianc e
Door to Door collection of dry waste including PW	Ongoing Fully or Partially at all ULBs with variable success rate.	100% Door to Door collection of Segregated Waste including PW need to be ensured in all ULBs.Proper segregation of PW and Solid Waste need to be achieved.	ULB	Immediate
Facilitate organized collection of PW at Waste transfer point or Material Recovery Facility	Not Available at ULBs except Rajpur Sonarpur and Maheshtala	To be introduced in all ULBs.	ULB	Immediate
PW collection Centers	Not available except at Maheshtala, Diamond Harbour and Joynagar Majilpur	PW collection Centres to be ensured in all ULBs.	ULB	Immediate

			1	
Awareness and education programs implementation	IEC activities on use of plastic taken up.	To Ensure Implementation of PW Management Rules, 2016, will conduct Surprise inspection on the commercial establishments and impose fine for those who store, sell and use the banned plastics. More Public Awareness and participation also to be created in this regard	ULB/ WBPC B	Immediate
Access to Plastic Waste Disposal Facilities	Availability only at Rajpur Sonarpur in PPP Model. Not available in other ULBs. A private Plastic reprocessing (large scale) unit namely M/s. KKALPANA INDUSTRIES (INDIA) LTD at 14, D.H. Road, Vill. + P.O Bhasa P.SBishnupur, DistSou Parganas, PIN-743503 Is established and functional	More Plastic Waste Disposal Facilities including Recycling facilities need to be setup.	ULB	Medium Term

## 3.3 Construction & Demolition (C & D) Waste Management

Construction and demolition waste is generated whenever any construction/ demolition activity takes place, such as, building roads, bridges; fly over, subway, remodelling etc. It consists mostly of inert and non-biodegradable material such as concrete, plaster, metal, wood, plastics etc.

Construction and Demolition Waste Management Rules 2016 provides that every waste generator shall be responsible for collection, segregation of concrete, soil and others and storage of construction and demolition waste generated separately, deposit at collection centre so made by the local body or handover it to the authorised processing facilities, ensure that there is no littering or deposition so as to prevent obstruction to the traffic or the public or drains.

Waste generators who generate more than 20 tons or more in one day or 300 tons per project in a month shall submit waste management plan and get appropriate approvals from the local authority before starting construction or demolition or remodeling work, segregate the waste into four streams such as concrete, soil, steel, wood and plastics, bricks and mortar, keep the concerned authorities informed regarding the relevant activities from the planning stage to the implementation stage and this should be on project to project basis.

Waste generators shall pay relevant charges for collection, transaction, processing and disposal as notified by the concerned authorities;

Local Authority shall be responsible for proper management of construction and demolition waste within its jurisdiction including placing appropriate containers for collection of waste, removal at regular intervals, transportation to appropriate sites for processing and disposal.

## A. Current status related to C&D Waste

	Baruipur	Not Available	
	Budge-Budge	0.83 MT/day	
Total C & D waste generation in MT per day	Diamond Harbour	Not Available	
(As per data from Municipal Corporations /	Jainagar-Mazilpore	Not Available	
Municipalities)	Maheshtala	1.933 MT/day	
	Pujali	Not Available	
	Rajpur Sonarpore	Not Available	
Does the District have access to C&D wasten	No		

# B. Identification of Action points and plan for C&D Waste Management

Action points For Town Municipalities	Action plan	responsible	Target time for compliance
Inventory of C&D Waste generation	<ol> <li>Survey of the C&amp;D generators under the jurisdiction of ULB.</li> <li>Identify regular bulk waste generators (Contractors or Builders)</li> <li>Distribution of Staffs in Collecting, Transporting and Processing of C&amp; D</li> </ol>	ULB	Mid Term
Implement scheme for permitting bulk waste generators	Contractors/Builders should have registration id in the ULBs to collect & transfer the C &D Wastes to the C&D Deposition Center for treatment. The generators should be charged as per by law.	C & D Wastes generators /Contractors/ Builders ULB	Mid term
Establishment of C&D Waste Deposition centers	<ol> <li>Identify and allocation of land for deposition center</li> <li>Construction and fencing of deposition center.</li> <li>Identify the transportation point.</li> </ol>	1. ULB 2. NGOs	Long Term
By-Laws for C & D Waste Management	Publish notification for registration of C &D Waste generators, generator charge, transportation cost, selling price, etc. By- Laws.	ULB staffs	Mid Term
C&D Waste recycling plant or linkage with	<ol> <li>Involve NGOs or to start up to establish a C&amp;D Waste recycling plant,</li> <li>Any ULB initiative (if possible)</li> </ol>	NGOs, Start up, ULB	Long Term

## **3.4 Bio-Medical Waste Management**

Bio-medical waste means any waste, which is generated during the diagnosis, treatment or immunization of human beings or animals or research activities pertaining thereto or in the production or testing of biological or in health camps.

Bio Medical waste includes all the waste generated from the Health Care Facility which can have any adverse effect to the health of a person or to the environment in general if not disposed properly. All such waste which can adversely harm the environment or health of a person is considered as infectious and such waste has to be managed as per BMWM Rules, 2016.

Salient Features of the BMW Rules:

All health care establishments (HCEs) generating and handling BMWs are required to obtain Authorization from the WBPCB. The authorization is one time for non-bedded occupiers.

In addition to obtaining authorization, all HCEs coming under the purview of the rules are required to submit <u>Annual Returns</u> on bio-medical waste generation and disposal to the State Board within 30th June every year as per Form IV of the Biomedical Waste Management Rules, 2016.

As per the provision of the rules it is mandatory for all HCEs to treat BMWs generated by them either on their own or through some authorized Common BMW Treatment Facility (CBWTF).

Colour of the Bags	Types of BMWs			
Red	Disposable contaminated waste which can be recyclable – will be disposed by autoclaving treatment followed by shredding, Tubing, Bottles, Intravenous tubes and sets, Catheters, Urine bags, Syringes (without needles and fixed needle syringes), Vaccutainers with their needles cut and gloves			
Yellow	Human anatomical wastes, Body parts / tissues etc., Cotton dressings, Plaster, Casts, Gauze pieces, Antibiotics and other drugs, Microbiology waste, Culture devices, Stocks or specimen, Microorganisms, Discarded linens, mattresses, dressings soiled with blood or body fluids, routine masks and gown			
Blue	Glassware – broken, Contaminated glass, Medicine Vials, Ampoules etc. (Puncture proof or leak proof Container)			
White	White (Translucent) – Waste sharps including metals – packed in puncture proof containers, Needles, Syringes with fixed needles, Scalpels, Blades, Lancet, Suture needle, Aluminum foil, Any contaminated sharp object causing puncture/cuts, Handed over to Waste Agency, when 2/3 full (Puncture Proof Container)			
Chemical/Liquid Waste	Liquid waste: To be treated with 1 to 2 % Hypochlorite or to have an ETP, Floor washing etc. should be pre-treated onsite using 1 - 2% Sodium Hypochlorite or connected to ETP			

#### How to segregate waste in Non-Chlorinated Bags

#### A. Current status related to Bio-Medical Waste

There are more than 500No.of bedded health care facilities including Government and Private Nursing Homes in the district and more than 250NosofClinicalLab/Diagnostic Centres in the district which produces about 711.5MT Bio Medical Waste annually.

Health District Name	Annual generation of BMW (kg/annum)	Annual generation of BMW in Government bedded HCUs (kg/annum)	Annual generation of BMW in Private bedded HCUs (kg/annum)	Annual generation of BMW in Non- bedded HCUs (kg/annum)
South 24 Parganas Health District	10,35,329.17	5,18,143.48	4,31,016.09	86,169.6

Total no. of Bedded	Non-bedded HCUs (Pathological lab &			
Health District Name Govt. Pvt.			Diagnostic Centres)	
South 24 Parganas Health District	107	153	374	

### B. Identification of Action points and plan for Bio-Medical Waste Management

Action points For Town Municipalities	Action plan	Agencies responsible	Target time for complianc
Collection, Segregation &Treatment of solid waste	Bio medical Waste to be managed in accordance withtheBioMedicalWasteManagement Rules, 2016. Tagging all the healthcare facilities with the concerned Municipalities/ Gram Panchayats for collecting the segregated solid waste and treating it.	HCF CMOH Pvt. Disposal Agencies Local Administration	On-going
Preparation of 'Inventory of Bio medical Waste Generation '	Procurement of different colour coded, paddle operated covered bins. Provision of BMW Common collection site.	WBPCB CMOH Concerned Health Care Facilities	On-going
Capacity building/training of HCFs	DQAU impart training to HCUs on yearly basis at CMOH Office/at facility level. Training related to Infection Control and BMW management will be provided to all category of staffs including Medical officers, Nursing staffs, Lab Tech, Pharmacist, GDA, Scavengers	Trainer from BMW Treatment/ Facility and facility Infection Control Nurse/ DQAU	On-going
Authorization of HCFs	HCFs apply to WBPCB for authorisation and CE license is granted/renewed on production of valid authorisation from WBPCB	WBPCB/ CMOH	On-going

Bio medical Waste Treatment and Disposal Facilities(CBMWTFs)	There are about 13 CBMWTFs in the State and Green tech Environ Management Pvt. Ltd. located at Mograhat, Dist 24 Parganas (S) is the major facility availed by the HCFs of the district. Tagging of all healthcare facilities with a Biomedical Waste Treatment and Disposal Facility (BMWTF), so that proper treatment of BMW can be done. Also, the BMWTF should collect waste from the facility on regular basis.	WBPCB/ CMOH	On-going
---	--	----------------	----------

### **3.5 Hazardous Waste Management**

"Hazardous waste" means any waste which by reason of characteristics such as physical, chemical, biological, reactive, toxic, flammable, explosive or corrosive, cause's danger or is likely to cause danger to health or environment, whether alone or in contact with other wastes or substances.

Details of Da	Present Status		
No. of Indust	No. of Industries generating HW		
	Quantity of incinerable (MT/annum)	355.11	
Quantity of HW in the	quantity of land-fillable (MT/annum)	1516.32	
district	quantity of recyclable/utilisable (MT/annum)	Recylable: 349.7 Utilisable: 2264.35	
	Quantity of Total hazardous waste generated (MT/Annum)	4485.48	
No. of captive	e/common TSDF	1	
Contaminate	Contaminated Sites or probable contaminated sites NA		

#### A. Current status related to Hazardous Waste:

### B. Identification of Action points and plan for Hazardous Waste Management

Action points For Town Municipalities	Action plan	Agencies responsible	Target time for compliance	
Preparation of 'Inventory of Hazardous Waste Generators'	Including Manufacturer /recycler/ refurbisher/handler of Lead Acid battery, and other lead scrap/ashes/residues not covered under Batteries (Management and Handling) Rules, 2001.	ULB/ GM, DIC/ WBPCB	On-going process	
Awareness/training of Waste Generators	ULBs take necessary steps for public awareness and importance of segregation of potentially hazardous domestic waste. Training on Handling/disposal will be provided to informal sector persons who are engaged in trading, dismantling, and recycling of e- waste/batteries.	ULB/ GM, DIC/ Industries	On-going process	
Regulation of		WBPCB		
industries and facilities generating Hazardous Waste	It is an ongoing process.	MOEF CPCB	On-going process	
Waste deposition centres for domestic hazardous waste	Collection takes place from individual source by respective agencies. ULBs need to establish waste deposition centres for domestic hazardous waste and give direction for waste generators to deposit domestic hazardous wastes at this centre for its safe disposal.	ULBs	Mid Term	
Monitoring of Compliance			On-going process	

### 3.6 E-Waste Management

Electronic waste or e-waste describes discarded electrical or electronic devices .Used electronics which are destined for refurbishment, reuse, resale, salvage recycling through material recovery, or disposal are also considered e-waste

#### A. Current status related to E- Waste:

At present E-waste management is in nascent stage in the district and only informal trading, dismantling, and recycling of e-waste exists in the District takes place.

However, the amount of E-waste is increasing significantly the District need to have a proper plan for E-waste Management.

Details of Data Requirement	Present Status
Inventory of E-Waste in MT/year	4077
Collection centers established by ULBs in the District	0
Collection centers established by Producers or their PROs	0
No authorized E-Waste recyclers / Dismantler	0

#### B. Identification of Action points and plan for E-Waste Management:

Action points For Town	Action plan	Agencies responsible	Target time for compliance
Collection of E-Waste	<ul> <li>Collection Centers to be established by ULBs</li> <li>Door to door collection</li> <li>Authorizing E-Waste collectors</li> </ul>	ULB	Mid Term - Long Term
Control E-Waste	Creation of Awareness on E- Waste handling and disposal	District Administration, GM DIC ULB	Mid Term

#### List of authorised Refurbisher/Dismantler/Recycler of e-wastes of South 24 Parganas District

SI No	Name & address of the Unit Permitted	Capacity	Validity
	M/s. Lubrina Recycling Pvt. Ltd. Vill –	Quantity permitted	valid for a period up to
1	Joychandipur, P.O. – Bakhrahat, P.S. –	1080 MT per annum	31/05/2026.
	Bishnupur, Dist. – 24 Parganas (S), Pin –		
	743377 Mr. Asish Lohiya		
	Mob. No.9831151692		
	M/s. OLD N FURNITURE	Quantity permitted	valid for a period up
2	323, K.P. Mondal Road, P.O. & P.S.:	180 MT per annum	to 30/09/2024
	BudgeBudge, Dist: 24 Pgs(S), Pin: 700137.		
	Mob. No. 9433747759/988333111		

## **Water Quality Management Plan**

## A. Current status related to Water Quality Management

Rivers (Name and length of each river in Km)Hugli, Matla, Bidyadhari, Raimangal, Saptamukhi rivers with their tributaries/distributaries from the main drainage in this district.Length of Coastline (if any)NANalas/ Drains/Creeks meeting RiversNALakes / Ponds (No and Area in Ha)NATotal Quantity of sewage from towns and cities in DistrictNAQuantity of industrial wastewaterNAPercentage of untreated sewageNADetails of bore wells and number of permissions given for extraction of groundwaterNo. of registration issued for bore wells = 51 No. Of permit issued for bore wells = 543Groundwater polluted areas if anyArsenic affected Blocks (10 nos.):BARUIPUR, Bhangore I, II, Bishnupur I, II, Sonarpur, Budge Budge II, Jaynagar I, Basanti, Magrahat II (As per Annual Report 2014-2015, SWID, WRIDD). The maximum value of Arsenic content was recorded to be 3.2 ppm at Baruipur (as per the report on National Aquifer Mapping & Management Plan, CGWB, )Polluted river stretches if any (Km)Hoogly River up to Diamond Harbour		
Nalas/ Drains/Creeks meeting RiversNALakes / Ponds (No and Area in Ha)NATotal Quantity of sewage from towns and cities in DistrictNAQuantity of industrial wastewaterNAPercentage of untreated sewageNADetails of bore wells and number of permissions given for extraction of groundwaterNo. of registration issued for bore wells= 51 No. Of permit issued for bore wells = 543Arsenic affected Blocks (10 nos.):BARUIPUR, Bhangore I, II, Bishnupur I, II, Sonarpur, Budge Budge II, Jaynagar I, Basanti, Magrahat II (As per Annual Report 2014-2015, SWID). The maximum value of Arsenic content was recorded to be 3.2 ppm at Baruipur (as per the report on National Aquifer Mapping & Management Plan, CGWB, )Salinity Affected blocks: (all 29 Blocks) (As per Annual Report 2014-2015, SWID, WRIDD)		Saptamukhi rivers with their tributaries/distributaries from the main
Lakes / Ponds (No and Area in Ha)NATotal Quantity of sewage from towns and cities in DistrictNAQuantity of industrial wastewaterNAPercentage of untreated sewageNADetails of bore wells and number of permissions given for extraction of groundwaterNo. of registration issued for bore wells= 51 	Length of Coastline (if any)	NA
Total Quantity of sewage from towns and cities in DistrictNAQuantity of industrial wastewaterNAPercentage of untreated sewageNADetails of bore wells and number of permissions given for extraction of groundwaterNo. of registration issued for bore wells= 51 No. Of permit issued for bore wells = 543Arsenic affected Blocks (10 nos.):BARUIPUR, Bhangore I, II, Bishnupur I, II, Sonarpur, Budge Budge II, Jaynagar I, Basanti, Magrahat II (As per Annual Report 2014-2015, SWID, WRIDD). The maximum value of Arsenic content was recorded to be 3.2 ppm at Baruipur (as per the report on National Aquifer Mapping & Management Plan, CGWB, )Salinity Affected blocks: (all 29 Blocks) (As per Annual Report 2014-2015, SWID, WRIDD)	Nalas/ Drains/Creeks meeting Rivers	NA
and cities in DistrictNAQuantity of industrial wastewaterNAPercentage of untreated sewageNADetails of bore wells and number of permissions given for extraction of groundwaterNo. of registration issued for bore wells= 51 No. Of permit issued for bore wells = 543Arsenic affected Blocks (10 nos.):BARUIPUR, Bhangore I, II, Bishnupur I, II, Sonarpur, Budge Budge II, Jaynagar I, Basanti, Magrahat II (As per Annual Report 2014-2015, SWID, WRIDD). The maximum value of Arsenic content was recorded to be 3.2 ppm at Baruipur (as per the report on National Aquifer Mapping & Management Plan, CGWB, )Salinity Affected blocks: ( all 29 Blocks) (As per Annual Report 2014-2015, SWID, WRIDD)	Lakes / Ponds (No and Area in Ha)	NA
Percentage of untreated sewageNADetails of bore wells and number of permissions given for extraction of groundwaterNo. of registration issued for bore wells= 51 No. Of permit issued for bore wells = 543 <b>Arsenic affected Blocks (10</b> nos.):BARUIPUR, Bhangore I, II, Bishnupur I, II, Sonarpur, Budge Budge II, Jaynagar I, Basanti, Magrahat II (As per Annual Report 2014-2015, SWID, WRIDD). The maximum value of Arsenic content was recorded to be 3.2 ppm at Baruipur (as per the report on National Aquifer Mapping & Management Plan, CGWB, )Salinity Affected blocks: ( all 29 Blocks) (As per Annual Report 2014-2015, SWID, WRIDD)	• • •	NA
Details of bore wells and number of permissions given for extraction of groundwaterNo. of registration issued for bore wells = 51 No. Of permit issued for bore wells = 543Arsenic affected Blocks (10 nos.):BARUIPUR, Bhangore I, II, Bishnupur I, II, Sonarpur, Budge Budge II, Jaynagar I, Basanti, Magrahat II (As per Annual Report 2014-2015, SWID, WRIDD). The maximum value of Arsenic content was recorded to be 3.2 ppm at Baruipur (as per the report on National Aquifer Mapping & Management Plan, CGWB, )Salinity Affected blocks: ( all 29 Blocks) (As per Annual Report 2014-2015, SWID, WRIDD)	Quantity of industrial wastewater	NA
permissions given for extraction of groundwaterNo. of registration issued for bore wells = 51 No. Of permit issued for bore wells = 543Arsenic affected Blocks (10 nos.):BARUIPUR, Bhangore I, II, Bishnupur I, II, Sonarpur, Budge Budge II, Jaynagar I, Basanti, Magrahat II (As per Annual Report 2014-2015, SWID, WRIDD). The maximum value of Arsenic content was recorded to be 3.2 ppm at Baruipur (as per the report on National Aquifer Mapping & Management Plan, CGWB, )Salinity Affected blocks: (all 29 Blocks) (As per Annual Report 2014-2015, SWID, WRIDD)	Percentage of untreated sewage	NA
Groundwater polluted areas if anynos.):BARUIPUR, Bhangore I, II, Bishnupur I, II, Sonarpur, Budge Budge II, Jaynagar I, Basanti, Magrahat II (As per Annual Report 2014-2015, SWID, WRIDD). The maximum value of Arsenic content was recorded to be 3.2 ppm at Baruipur (as per the report on National Aquifer Mapping & Management Plan, CGWB, )Salinity Affected blocks: (all 29 Blocks) (As per Annual Report 2014-2015, SWID, WRIDD)	permissions given for extraction of	e e e e e e e e e e e e e e e e e e e
Polluted river stretches if any (Km) Hoogly River up to Diamond Harbour	Groundwater polluted areas if any	nos.):BARUIPUR, Bhangore I, II, Bishnupur I, II, Sonarpur, Budge Budge II, Jaynagar I, Basanti, Magrahat II (As per Annual Report 2014-2015, SWID, WRIDD). The maximum value of Arsenic content was recorded to be 3.2 ppm at Baruipur (as per the report on National Aquifer Mapping & Management Plan, CGWB, ) Salinity Affected blocks: ( all 29 Blocks) (As
	Polluted river stretches if any (Km)	Hoogly River up to Diamond Harbour

Station on Basin- Ganga	Water Body	Human Activities	Frequen cy Of Monitori ng	CP CB Stat ion Cod e	Dat e of Sam plin g	Colo r & Inte nsity	Odou r:	Visible effluent discharg e
AMTOLA ON DIAMOND HARBOUR ROAD, 24 PARGANAS (S)	null	Domestic	Half yearly	2547	04/1 0/20 23	Rain y	Odour less	None
GANGA AT DIAMOND HARBOUR, WEST BENGAL	Ganga	Navigation	Quartyerl y	1469	28/0 3/20 24	Sunn y	Odou rless	None
RESIDENTIAL AREA AT SONARPUR	Ground Water at Sonarpu r	Drinking & Domestic	Half yearly	1936	10/1 0/20 23	Sunn y	Odour less	None
Ground water at Shyampur, Budge Budge	Well	Drinking & Domestic	Half yearly	4737	09/1 0/20 23	Clear	Odour less	None

## B. Identification of Action points and plan for Water Quality Management:

Action points For Town Municipalities	Action plan	A • •1 1	Target time for compliance
Inventory of water resources in District	Inventory of water resources in District covering River sand other natural water bodies, Nalas/Drains meeting Rivers Lakes/Ponds, etc Total Quantity of sewage and industrial discharge area is to be assessed.	ULBs, UDMA, WRRID, WBPCB, Public Health Engineering Department (PHED), Central Groundwater Board (CGWB), Irrigation and Waterways Department (IWD), District Administration, UD&MA, DD	Immediate
Collection of Water Quality Data	The Chemical Laboratories of the SWID under WRIDD are doing chemical testing of water samples which are collected from the P.H.S of the department twice in a year for the ground water quality assessment (Pre monsoon and Post monsoon). Pollution Control Board is also collecting periodic water quality data from designated locations.	WBPCB,SWID	Mid to Long Term

Control of Ground	The tube wells withdrawing	SWID, Agriculture and PHE	Immediate
Water Quality	groundwater for drinking purposes, should be frequently tested for Arsenic Rainwater harvesting to be promoted.		
	Modern agricultural management and irrigation practices should be adopted to reduce withdrawal of ground water		
Control of River side Activities	Riverside activities like River Side open defecation, Dumping of SW on riverbanks, Idol immersion etc. to be controlled	Dist. Admin PHE, BDOs ULBs	Immediate
Awareness Activities	District and Block level campaigns on protection of water quality and Control of Water Pollution in Rivers.	PHE, BDOs	Immediate
Protection of Flood plains	Encroachment of flood plains to be regulated.	Dist. Admin, Irrigation L&LR Department.	Immediate
Rain water Harvesting	A separate Action plan for Rain water harvesting in line with Govt policy need be prepared.	Agri-Irrigation	Mid Term
Complaints redressal system	Complaints redressal system in District is already functioning	District Administration, WBPCB	Continuous

## **Domestic Sewage Management Plan**

Domestic Sewage includes all wastewater generated by home dwellings, public restrooms, hotels, restaurants, motels, resorts, schools, places of worship, sports stadiums, hospitals and other health centres, apartments and the like. They all produce high volumes of wastewater.

#### A. Current status related to Domestic Sewage Management:

No of Class-II towns and above	NA
No of Class-I towns and above	NA
No of Towns STPs installed	2
No of Towns needing STPs	5
No of ULBs having partial underground sewerage network	Budge Budge Municipality (16 out of 20 Wards)
No of towns not having sewerage network	NA
Total Quantity of Sewage generated in District from Class II cities and above (MLD)	NA
Quantity of treated sewage flowing into Rivers (directly or indirectly)	Data not available
Quantity of untreated or partially treated sewage (directly or indirectly)	Data not available
Quantity of sewage flowing into lakes	Data not available
Total available Treatment Capacity	9.30 MLD Budge Budge Municipality & 2.03 MLD Diamond Harbour Municipality

### **B.** Identification of Action points and plan for Domestic

### Sewage Management:

Action points	Gaps and action plan	Responsible agency	Timeline for completion of action plan
Inventory of Sewage Management	To assess sources of generation of wastewater and quantity of wastewater production in urban areas	UDMA/WBPCB / PHE/ULBs	Short Term to Mid Term
Sewage Treatment Plants (STPs)	Existing STPs maintained by KMDA to be upgraded /augmented.	UDMA/ KMDA	Short Term
Underground sewerage network	<ul> <li>(a). STP of Mahestala Municipality of capacity 35 MLD are under construction stage</li> <li>(b). 10.4 MLD capacity STP at Diamond Harbour are under proposal stage</li> <li>(c). 8 KLD capacity FSTP at (Pujali) is under process of sanction.</li> <li>(d). State is also planning for setting up of STPs and FSTPs to mitigate the gap in a phased manner funding from NNCG, AMRUT, State Funds subject to the availability of land.</li> </ul>	UDMA/ ULBs	Long Term

## Industrial Waste Water Management Plan

### A. Current status related to Industrial Waste Water Management:

Number of Red, Orange, Green and White industries in the District	Red- 473, Orange- 455, Green- 635, Healthcare-543
No of Industries discharging wastewater	500
Total Quantity of industrial wastewater generated (MLD)	2000
Quantity of treated industrial wastewater discharged into Nalas / Rivers	2000
Common Effluent Treatment Facilities	1
No of Industries meeting Standards	Figure varies depends on numbers of waste water samplings and its analysis report
No of Industries not meeting discharge StandardsFigure varies depends on number waste water samplings and its an report. Action is taken for not mee discharge Standards	

### **B. Identification of Action points and plan for Industrial Waste**

#### Water Management:

Action points	Gaps and action plan	Responsible agency	Timeline for completio n of action plan
Compliance to discharge norms by Industries	Stringent action against the identified industries not meeting discharge standards and in operation without Consent. To assess the existing centralized and decentralized plants of wastewater treatment especially the Sewage Treatment Plants (STPs), Effluent Treatment Plants (ETPs) & Common Effluent Treatment Plants (CETPs) and take appropriate measures for upgradation or expansion. To identify bulk users of water like Industrial Clusters, Metro rail, Indian Railways, Infrastructure Projects, Construction Sectors, etc.	WBPCB, DEPT OF ICE, MSME	Short-term to medium- term
Complaint redressal system	Complaint redressal to be strengthened and frequency of inspection by enforcing authorities to be increased.	WBPCB/GM DIC	Immediate

## **Air Quality Management Plan**

### A. Current status related to Air Quality Management

Details of data requirement	Present status	
Number of Automatic Air Quality monitoring stations	Operated by SPCB / State Govt / Central govt./ PSU agency	8
in the district.	Operated by Industry:	0
Number of manual monitoring stations operated by SPCBs	Baruipur	1
	Amtala	1
Name of towns / cities comply with national a stations	U	South 24 Parganas (in terms of PM10)
No of air pollution indu	astries	
No of air pollution industries Prominent air polluting sources (Large Industry / Small Industry/ Diesel and Petrol engine/ Vehicles, Thermal Power plants)		<ol> <li>Industries with major emission potential:         <ul> <li>Thermal Power Plant: CESC LTD, Budge Budge</li> <li>Food Industries: IFB Agro Industries Ltd, Noorpur</li> <li>Plywood industries</li> <li>Dyeing &amp; bleaching industries</li> </ul> </li> <li>Vehicular pollution</li> <li>Other potential emission sources like:         <ul> <li>Brick Fields</li> <li>Fugitive emission from Construction sector</li> <li>Garbage &amp; Leaf burning</li> <li>Stubble Burning</li> </ul> </li> </ol>

### **B.** Identification of Action points and plan for Air Quality

### Management

S. No.	Action points	Indicative Action Plan	Responsible agency	Timeline for completio n ofaction plan
1.	Identification of prominent air polluting sources?	8 no. Automatic and 2 no. Manual Air Quality monitoring stations of SPCBs /CPCB are periodically monitoring Air quality.	District Authorities/W est Bengal Pollution Control Board (WBPCB)	6 months
2.	Ambient Air quality data.	This data can be easily accessible in <u>https://www.wbpcb.gov.in/</u> or <u>http://emis.wbpcb.gov.in/airquality/citizenr</u> <u>eport.do</u> link.	WBPCB/CPCB	Continuous
3.	Setting up of Continuous Ambient Air Quality Monitoring Stations	<ul> <li>Ambient Air Quality Monitoring Station (AAQMS) in South 24 Parganas District - 8 no. Automatic and 2 no. Manual Air Quality monitoring stations</li> <li>Use air quality sensors/ earth-observation based monitoring at probable hotspots to complement air-quality monitoring (based on CPCB/ MoEF&amp;CC guidelines) may also be explored.</li> </ul>	District Authorities/ /WBPCB)/CPC B	Ongoing
4.	District level Action Plan for Air Pollution	To control Air Pollution, the district has already started promoting Public Transport systems, E-mobility, LPG based cooking, carpeting of open areas. Control of emission from Thermal Power Plant, Dyeing & Bleaching Industry shall be done. Emission from Brick fields shall also be monitored.	District Administration Authorities/Regio nal Transport Office (RTO)/ District Forest Office (DFO), WBPCB, ULBs, Police Authorities	Immediate

5.	Monitoring of compliance by Industries / Brick Kilns	<ul> <li>Industrial emission:</li> <li>Strengthen and implement strategies needed for critically polluted industrial areas. Implement existing standards for PM and ensure compliance through regular testing and Inspection Identify the units that need to install Continuous Emission Monitoring System /Br (CEMS) across all targeted and applicable polluting industry: Ensure calibration and working of CEMS in all industries in the urban airshed or area of influence and provide information to monitoring agencies to take appropriate actions.</li> <li>Brick fields: Emission from Brick fields shall also be monitored.</li> </ul>	District Authority/ Urban Local bodies (ULBs)/ Police Authority/ Agriculture Department/R egional Transport Office (RTO) /West Bengal Pollution Control Board (WBPCB)/ District Industrial Centre (DIC)	Immediate
	Monitoring of Polluting Vehicles & Promotion of clean Energy	<ul> <li>Vehicular emission:</li> <li>Stress will be given for setting up more Auto Emission Testing Centres in the ot district in addition to the existing centres.</li> <li>RTO will ensure that all Auto Emission Testing Centres functions as per Govt norms.</li> <li>Promotion of Clean fuels:</li> <li>To control Air Pollution, the district has already started promoting Public Transport systems, E-mobility, use of LPG as cleaner fuel alternative.</li> </ul>		
	Hotspots of Air Pollution (other sources)	Garbage burning and indiscriminate stubble burning should be prohibited. Emission from construction sector shall also be reduced.		
6.	Awareness on Air Quality	<ul><li>Public awareness to be created through IEC Campaign with participation of Self-Help Groups (SHGs), Non-Governmental Organizations (NGO), Students, Media etc.</li><li>Mobile App and Online Portal has been developed by WBPCB.</li><li>Dissemination of information on local air quality in towns located in District is already done.</li></ul>	District Authority/Gen eral Managers District Industrial Centers (GMDIC)/ WBPCB/ NGOs/ Gram Panchayat (GP)	Immediate/ Ongoing

## **Mining Activity Management Plan**

### A. Current status related to Mining

Type of Mining Activity	Major Minerals - Nil Minor Minerals - Silt Brick Earth
No. of licensed Mining operations in the District	Sand / Other Major Minerals- Nil Silt Brick Earth - 51 Brickfields
% Area covered under mining in the District	NA
Area of Sand Mining (sq Km)	NA
Area of sand Mining (River bed/estuary/non river deposit)	NA

### **B. Identification of Action points and plan for Mining Activities**

Action points	Gaps and action plan	Responsible agency	Timeline for completion of action plan
Monitoring of Mining activity	Brick Klins need to be monitored for Environmental Pollution and illegal extraction of earth.	WBPCB L&LR Department	Continuous
Inventory of illegal mining if any mining	Need stringent monitoring: Ban illegal mining. Take stringent action against brick kilns located near the urban areas.	WBPCB, District Administration, District Police Administration	Short-term to medium-term action (6 months to 1 year)
Environment compliance by Mining industry	Brick Klins need to obtain clearance from WBPCB & L&LR Department	WBPCB L&LR Department	Continuous

## **Noise Pollution Management Plan**

Noise can be defined as unwanted or undesired sound and Noise pollution simply means when there is a lot of noise in the environment which is consequentially harming the environment .Noise pollution affects both human health and behaviour. Noise pollution also impacts the health and well-being of wildlife. Most activities that cause pollution are essential to meet the needs of the growing population and development. Therefore, preventive measures to minimize pollutants are more practical than their elimination.

#### A. Current status related to Noise Pollution Management:

No. of noise measuring devices	
available with various agencies in	Data Not Available
district	

#### B. Identification of Action points and plan for Noise Pollution Management:

Action points	Gaps and action plan	Responsible agency	Timeline for completio n of action plan
Availability of Sound/Nois e Level Meters.	PCB or its authorized Agency will conduct Noise level Monitoring. 5 nos. noise monitoring station exists within South 24 parganas. Mitigate data gap:-identified areas (panchayat & municipal areas )to collect and share data on asked questions with utmost priority	WBPCB, ULBs, GPs	Short-term to medium- term action
Ambient Noise Level monitoring.	Capacity to monitor noise levels:-Install noise pollution monitoring systems based on land use as suggested in the Noise Pollution (Regulation and Control Rules 2000)	WBPCB, ULBs, GPs	Short-term to medium- term action (6 months to 1 year)
Signboards in Noise zones	Identify silence zones Categoriation of areas into industrial, commercial residential or silence areas/zones	WBPCB, ULBs, GPs	Short-term to medium- term action (6 months to

			1 year)
Monitorin g of polluting vehicle	RTO and WBPCB will take steps for monitoring/ checking of vehicles to ensure environmental norms are followed by the vehicles.	RTO/WBPCB	Continuous
Restriction on use of loud speakers/ PA systematic and monitoring	Loud speaker or a public address system is allowed to be used without obtaining written permission from the authority. A loud speaker or a public address system is not allowed to be used at night (between 10.00 p.m. to 6.00 a.m.) Special team for monitoring during festivals.	District Administratio n /SDO	Continuous
Complaint redressing system	Compliance to ambient noise:- Increase frequency of implementation of ambient noise standards	District Administratio n, District Police Adminstration , Traffic police and transport Department	Short-term to medium- term

## Sundarban Mangroves Management Plan

### A. Current status related to Sundarban Mangrovs:

Total area of Sundarban	9600 sq.km.	
Biosphere Reserve -		
Forest area of Sundarbans India		
Endangered , Threatened and extinct species	Bengal tiger, estuarine crocodile, northern river terrapin, olive ridley sea turtle, Gangetic dolphin, Irrawaddy dolphin, Hump back dolphin, ground turtles, hawksbill sea turtles and different types reptiles, insects, Water birds Mollusks etc. Hog deer (Axis porcinus), water buffalos (Bubalusbubalis), barasingha or swamp deer (Cervusduvauceli), Javan rhinoceros (Rhinoceros sondaicus), and the mugger crocodile (Crocodylus palustris) Mangrove species – IUCN categorised 11 no of mangrove species as Rare, Endangered & Threatened. Such as Sundari (Heritiera spp.), Intsia bijuga, Cynometra iripa etc	
Importance of Mangrove Forests	Mangrove forests of the Sunderbans provide a lot of protection from natural calamities. It acts as bio- shield or natural defence against disaster. Acts as a carbon sink as mangrove ecosystem absorbs more carbon than the other land-based forests. This provides breeding grounds for fisheries and suitable habitat for enriched biodiversity. Unique Flora and Fauna of the area.	
Threats to Mangrove Forests	Frequent Cyclones and Climate change, Sea level rise, increasing salinity, biotic pressure are some of the major threats to mangroves. Recently huge number of mangroves damaged by the catastrophic effect of super cyclone likes Amphan Bulbul, YAAS etc. Increasing Anthropogenic pressure.	

### B. Identification of Action points and plan for Sundarban

### **Mangroves Management:**

Action points	Gaps and action plan	Responsib le agency	Timeline for completi on of action plan	
Plantation of Mangrove and associated species.	The proposal of 335 ha mangrove plantation is submitted under MISHTI scheme in forest land for Raising of community mangrove nursery and Plantation of Mangroves with its associated species.	Forest Deptt.	Short Term	
Major Species selected for Plantation	<ul> <li>KHALSI Aegiceros corniculata</li> <li>KALO BAINE Avicenia alba</li> <li>PEYARA BAINE Avicennia marina KANKRA Bruguiera gymnorrhiza</li> <li>JHAMTI GORAN Ceriops decandra</li> <li>BOKUL KANKRA Bruguiera parviflora</li> <li>MOTH GORAN Ceriops tagal</li> <li>KEORA Sonneratia sp.</li> <li>SUNDARI- Heritiera fomes etc.</li> </ul>	Forest Dept /SDB/ Panchayat	Short Term	
Restoration of mangrove ecosystem.	The aim is to support alternative livelihood without destroying the mangrove forest. Restricted number of tourists in peak seasons will reduce pressure on ecosystem Illegal Fisheries and other activities causing damage to mangroves need to be strictly stopped. All development activities need to be strictly in accordance with CRZ notifications and other regulations applicable. Protection & Conservation of existing mangrove forests.	Forest Deptt /Fisheries Deptt /PDDRDC /MGNREG A /SCZMA	Short Term term	
Control of Pollution	Plastic Wastes generated by Tourists and local residents need to be controlled Oil spill from boats/vessels need to be checked regularly Massive awareness generation	Forest Deptt/ WBPCB/ RTO	Immediate	

## **Wetlands Management Plan**

Wetlands are dynamic areas, open to influence from natural and human factors. In order to maintain their biological diversity and productivity and to allow wise use of their resources by human beings, some kind of overall agreement is needed between the various owners, occupiers and interested parties. The management planning process provides this overall agreement. In other words, the management plan provides the basis for maintaining the ecological character of a wetland and to allow wise use of the resources by the owner and/or agreed users.

	1. East Kolkata Wetlands (Ramsar site)
Major Wetlands	2. Sundarban Wetland (Ramsar Site)
	3. Other Wetlands
	a. East Kolkata Wetland Management
	Authority (EWMA) for East Kolkata
Management Authority	Wetlands
	b. District Administration for other wetlands
	a. East Kolkata Wetlands Management
	Action Plan 2021-26 has been prepared
	by the Department of Environment,
Status of Wetland Management	Government of West Bengal in 2021
Plan	b. District Level Wetlands Management
	Plan is integrated under District
	Environment Plan.

#### A. Current status related to Wetlands Management:

### B. Identification of Action Points and plan for Wetlands Management

Action points	Action plan	Agencies responsible	Target time for
Preparation of Integrated Inventory of wetlands, Notification , data collection and mapping of Wetlands	Major wetlands in the district has been identified and proposal has been sent to EKWMA (Nodal Body) for notification under Wetlands (Conservation and Management) Rules, 2017 Data about land use patterns, biodiversity, ecosystem, nutrient levels, major pollutants etc. for each wetland need to be collected in more details.		Immediate/ Ongoing
	Delineating wetlands, wetlands complexes and	Deptt. Forest	,

		$\mathbf{D}^{\prime}$	т 1. /
Creating Public Awareness and community participation in wetlands management	Communication, Education, Participation and Public Awareness through signage at major points, webpage, establishment of community advisory group, resource material and workshop and public events, etc.	Dist. Admin BDOs , ULBs, Fisheries deptt. Forest Deptt.	Immediate
		Forest Deptt.	
land use	maintained in line with regulatory requirements under Wetlands (Conservation and Management) Rules, 2017 and Acts in force. The following activities shall be prohibited within the wetlands, namely,-	Authorities, L&LR Deptt., WBPCB, Dist. Admin, Fisheries Deptt. Forest Deptt. BDOs , ULBs	Immediate/ Ongoing

Monitoring System to be put in place and used.community involvement and development of functional surveillance system. Preparation of Health Card for individual wetlands and periodic review.WBPCB, BDOs , ULBsWater and Waste Management and Pollution AbatementSewage quantity and quality received within the wetland to be efficiently treated applying traditional waste recovery practices.Dist. Admin Mid Term to Long TermWater and Waste Management and Pollution AbatementSewage quantity and quality received within the wetland to be efficiently treated applying traditional waste recovery practices.WBPCB, WBPCB, TermPollution AbatementLocal action for addressing issues like solid waste dumping, degradation due to anthropogenic activities etc.PHE, WRIDDPreparation of Scientific count, biodiversity and other local factors Management wetland to be taken up for each identified Plan for each wetland.Scientific Research Organisations, Expert NGOs, Local Communities etc.Department, on, BDOs, Fisheries Deptt, expert, Agriculture				
System to be put in place and used.functional surveillance system. Preparation of Health Card for individual wetlands and periodic review.WBPCB, BDOs , ULBsWater and Waste Management and Pollution AbatementSewage quantity and quality received within the periodic review.BDOs , ULBsWater and Waste Management and Pollution AbatementSewage quantity and quality received within the be efficiently treated applying traditional waste recovery practices. Pollution AbatementMid Term to Long WBPCB, TermAbatement Management and Pollution AbatementLocal action for addressing issues like solid waste dumping, degradation due to anthropogenic activities etc.WRIDDPreparation of Scientific count, biodiversity and other local factors Management wetland including socio-economic dependence for each Management wetland.EnvironmentLong Term Department, WBPCB, ULBs,Preparation of Scientific count, biodiversity and other local factors (count, biodiversity and other local factors Management wetland to be taken up for each identified Plan for each wetland to the taken up for each identified Involvement of Scientific Research Organisations, Expert NGOs, Local Communities etc.WILBs, Fisheries Deptt, Agriculture		Continuous monitoring of wetlands through	Dist. Admin	Mid term
System to be put inflictional surventance system.in place and used.Preparation of Health Card for individual wetlands and periodic review.BDOs , ULBsWater and Waste Management and Pollution AbatementSewage quantity and quality received within the wetland to be efficiently treated applying traditional waste recovery practices. Pollution AbatementMid Term Waste WBPCB,Pollution AbatementLocal action for addressing issues like solid waste dumping, degradation due to anthropogenic activities etc.PHE, WRIDDPreparation of ScientificCother methods of pollution abatement like waste water treatment facility , Canals etc.to be explored as per requirement.BDOs , ULBs,Preparation of ScientificScientific study of ecosystem, nutrients, species count, biodiversity and other local factors Management wetland to be taken up for each identified Management wetland.EnvironmentLong Term Department, WBPCB, ULBs,Plan for each widy of individualInvolvement of Scientific Research Organisations, Expert NGOs, Local Communities etc.ULBs, Fisheries Deptt, Agriculture	U	· · ·	WBDCB	
used.wetlands and periodic review.DDOS, ULBsWater and WasteSewage quantity and quality received within the wetland to be efficiently treated applying traditional waste recovery practices.Mid Term to Long TermPollution AbatementLocal action for addressing issues like solid waste dumping, degradation due to anthropogenic activities etc.PHE, WRIDDOther methods of pollution abatement like waste water treatment facility , Canals etc. to be explored as per requirement.BDOs , ULBs,Preparation of Scientific Pan for each identifiedScientific Research Organisations, Expert NGOs, Local Communities etc.Department, DistrictWetland based on study of individualInvolvement of Scientific study IntegratedAgriculture	-		WDI CD,	
Water and Waste Management and Pollution AbatementSewage quantity and quality received within the wetland to be efficiently treated applying traditional waste recovery practices.Dist. Admin to Long TermPollution AbatementLocal action for addressing issues like solid waste dumping, degradation due to anthropogenic activities etc.PHE, WRIDDPreparation of ScientificScientific study of ecosystem, nutrients, species scientificBDOs , ULBs,Preparation of ScientificScientific study of ecosystem, nutrients, species including socio-economic dependence for each wetland.Environment Long Term Organisations, Expert NGOs, Local Gommunities etc.Wetland bidotividualInvolvement of Scientific Research Communities etc.ULBs,Preparation dividualScientific study IntegratedAgriculture	-	-	BDOs ,	
Waste Management and Pollutionwetland to be efficiently treated applying traditional waste recovery practices.WBPCB, Termto Long TermAbatementLocal action for addressing issues like solid waste dumping, degradation due to anthropogenic activities etc.PHE, WRIDDOther methods of pollution abatement like waste water treatment facility , Canals etc.to be explored as per requirement.BDOs , ULBs,Preparation of ScientificScientific study of ecosystem, nutrients, species including socio-economic dependence for each wetland to be taken up for each identified Plan for each wetland based on study of individual ecosystem andInvolvement of Scientific Research Organisations, Expert NGOs, Local Communities etc.Involvement of Scientific study IntegratedNBPCB, Deptt, Agriculture	used.	wetlands and periodic review.	ULBs	
Waste Management and Pollutionwetland to be efficiently treated applying traditional waste recovery practices.WBPCB, Termto Long TermAbatementLocal action for addressing issues like solid waste dumping, degradation due to anthropogenic activities etc.PHE, WRIDDOther methods of pollution abatement like waste water treatment facility , Canals etc.to be explored as per requirement.BDOs , ULBs,Preparation of ScientificScientific study of ecosystem, nutrients, species including socio-economic dependence for each wetland to be taken up for each identified Plan for each wetland based on study of individual ecosystem andInvolvement of Scientific Research Organisations, Expert NGOs, Local Communities etc.Involvement of Scientific study IntegratedNBPCB, Deptt, Agriculture				
Waste Management and Pollutionwetland to be efficiently treated applying traditional waste recovery practices.WBPCB, Termto Long TermAbatementLocal action for addressing issues like solid waste dumping, degradation due to anthropogenic activities etc.PHE, WRIDDOther methods of pollution abatement like waste water treatment facility , Canals etc.to be explored as per requirement.BDOs , ULBs,Preparation of ScientificScientific study of ecosystem, nutrients, species including socio-economic dependence for each wetland to be taken up for each identified Plan for each wetland based on study of individual ecosystem andInvolvement of Scientific Research Organisations, Expert NGOs, Local Communities etc.Involvement of Scientific study IntegratedNBPCB, Deptt, Agriculture				
Management and Pollutiontraditional waste recovery practices.WBPCB, PHE, WRIDDTermAbatementLocal action for addressing issues like solid waste dumping, degradation due to anthropogenic activities etc.PHE, WRIDDOther methods of pollution abatement like waste water treatment facility , Canals etc.to be explored as per requirement.Zilla ParishadPreparation of ScientificScientific study of ecosystem, nutrients, species count, biodiversity and other local factorsEnvironment Long Term Department,Wetland Management Wetland to be taken up for each identified Plan for each wetland based on study of individual ecosystem andInvolvement of Scientific Research Organisations, Expert NGOs, Local Communities etc.ULBs, Fisheries Deptt, Agriculture	Water and	Sewage quantity and quality received within the	Dist. Admin	Mid Term
Management and PollutionLocal action for addressing issues like solid waste dumping, degradation due to anthropogenic activities etc.PHE, WRIDDAbatementLocal action for addressing issues like solid waste dumping, degradation due to anthropogenic activities etc.Zilla ParishadOther methods of pollution abatement like waste water treatment facility , Canals etc.to be explored as per requirement.BDOs , ULBs,Preparation of ScientificScientific study of ecosystem, nutrients, species including socio-economic dependence for each wetlandEnvironmentLong Term WBPCB, DistrictManagement Wetlandwetland.Administrati on, BDOs, ULBs,Identified Wetland based on study of individual ecosystem andInvolvement of Scientific Research Organisations, Expert NGOs, Local Communities etc.ULBs, Fisheries Deptt, Agriculture			WDDCD	to Long
AbatementLocal action for addressing issues like solid waste dumping, degradation due to anthropogenic activities etc.WRIDDZilla ParishadZilla ParishadOther methods of pollution abatement like waste water treatment facility , Canals etc.to be explored as per requirement.BDOs , ULBs,Preparation of ScientificScientific study of ecosystem, nutrients, species count, biodiversity and other local factorsEnvironmentLong TermWetland including socio-economic dependence for each wetland to be taken up for each identified Wetland based on study of individual ecosystem andInvolvement of Scientific Research Organisations, Expert NGOs, Local Communities etc.ULBs, Fisheries Deptt, Agriculture	Management and	traditional waste recovery practices.	WDPUD,	Term
Abatementwaste dumping, degradation due to anthropogenic activities etc.Zilla ParishadOther methods of pollution abatement like waste water treatment facility , Canals etc.to be explored as per requirement.BDOs , ULBs,Preparation of ScientificScientific study of ecosystem, nutrients, species including socio-economic dependence for each wetlandEnvironmentLong Term Department,Wetland including socio-economic dependence for each wetland to be taken up for each identified lidentified wetland.District Administrati on, BDOs, ULBs,Wetland based on study of individual ecosystem andInvolvement of Scientific Research Organisations, Expert NGOs, Local Communities etc.ULBs, Fisheries Deptt, Agriculture	Pollution		PHE,	
anthropogenic activities etc.Zilla ParishadOther methods of pollution abatement like waste water treatment facility , Canals etc.to be explored as per requirement.BDOs , ULBs,Preparation of Scientific count, biodiversity and other local factors including socio-economic dependence for each wetlandDepartment, WBPCB, DistrictWetland including socio-economic dependence for each wetland.WBPCB, ULBs,Involvement of Scientific Research organisations, Expert NGOs, Local communities etc.Manage Fisheries Deptt, Agriculture	Abatement		WRIDD	
Preparation of ScientificScientific study of ecosystem, nutrients, species count, biodiversity and other local factorsParishad BDOs , ULBs,Preparation of ScientificScientific study of ecosystem, nutrients, species count, biodiversity and other local factorsEnvironment Long Term Department,Wetland Management including socio-economic dependence for each wetland to be taken up for each identified Wetland based on study of individual ecosystem andDistrict Administrati on, BDOs, ULBs,			7.11	
Other methods of pollution abatement like waste water treatment facility , Canals etc.to be explored as per requirement.BDOs , ULBs,Preparation of ScientificScientific study of ecosystem, nutrients, species count, biodiversity and other local factorsEnvironment Long Term Department,Wetland Managementincluding socio-economic dependence for each wetland to be taken up for each identified Plan for each identified Wetland based on study of individualInvolvement of Scientific Research Organisations, Expert NGOs, Local Communities etc.on, BDOs, ULBs, Fisheries Deptt, Agriculture		anthropogenic activities etc.		
water treatment facility , Canals etc.to be explored as per requirement.BDOs , ULBs,Preparation of ScientificScientific study of ecosystem, nutrients, species count, biodiversity and other local factorsEnvironmentLong TermScientific Wetland Management identified Wetland based on study of individualincluding socio-economic dependence for each wetland to be taken up for each identified Organisations, Expert NGOs, Local Communities etc.WBPCB, District Administrati on, BDOs, ULBs, Fisheries Deptt, Agriculture				
water treatment facinity , Calais etc. to be explored as per requirement.ULBs,Preparation of ScientificScientific study of ecosystem, nutrients, species count, biodiversity and other local factors including socio-economic dependence for each wetland to be taken up for each identified Plan for each wetland based on study of individualEnvironment Long Term Department, WBPCB, District Administrati on, BDOs, ULBs, Fisheries Deptt, Agriculture		-	BDOs .	
Preparation of ScientificScientific study of ecosystem, nutrients, species count, biodiversity and other local factorsEnvironment Long TermWetlandincluding socio-economic dependence for each including socio-economic dependence for each wetland to be taken up for each identified Wetland based on study of individualWBPCB, District Administrati on, BDOs, ULBs, Fisheries Deptt, Agriculture			,	
Scientificcount, biodiversity and other local factorsDepartment,Wetlandincluding socio-economic dependence for eachWBPCB,Managementwetland to be taken up for each identifiedDistrictPlan for eachwetland.AdministratiidentifiedInvolvement of Scientific ResearchULBs,Wetland based onOrganisations, Expert NGOs, LocalFisherieson, BDOs,Deptt,Agriculture				T D
Wetlandincluding socio-economic dependence for eachWBPCB,Managementwetland to be taken up for each identifiedDistrictPlan for eachwetland.AdministratiidentifiedInvolvement of Scientific Researchon, BDOs,Wetland based onOrganisations, Expert NGOs, LocalFisheriesondividualEcosystem andBased on scientific study IntegratedDeptt,	-			Long Term
Management Plan for each identifiedwetland to be taken up for each identified wetland.District Administrati on, BDOs, ULBs, Fisheries Deptt,Wetland based on study of individualInvolvement of Scientific Research Organisations, Expert NGOs, Local Communities etc.On, BDOs, ULBs, Fisheries Deptt,			-	
Plan for each identifiedwetland.Administrati on, BDOs,Wetland based on study of individualInvolvement of Scientific Research Organisations, Expert NGOs, Local Communities etc.ULBs, Fisheries Deptt,Based on scientific study IntegratedAgriculture			· · ·	
identified Wetland based on study of individual ecosystem and Based on scientific study Integrated on scientific study Integrated on scientific study Integrated on, BDOs, ULBs, Fisheries Deptt, Agriculture	U	-		
Wetland based on study of individual ecosystem andInvolvement of Scientific Research Organisations, Expert NGOs, Local Communities etc.ULBs, Fisheries Deptt,Individual ecosystem andBased on scientific study IntegratedDeptt,		wetland.		
Wetland based on study of individualOrganisations, Expert NGOs, Local Communities etc.OLBs, Fisheries Deptt,ecosystem andBased on scientific study IntegratedAgriculture		Involvement of Scientific Research		
study of individualFisheries Deptt,ecosystem andBased on scientific study IntegratedAgriculture			,	
individualDeptt,ecosystem andBased on scientific study IntegratedAgriculture	study of			
	individual			
local Management Plan to be prenared for each Dept	ecosystem and	Based on scientific study Integrated	Agriculture	
management i fan to be prepared for each prept.	local	Management Plan to be prepared for each	Deptt.	
requirements. wetland suggesting 'wise use' of wetlands,	requir <mark>emen</mark> ts.	wetland suggesting 'wise use' of wetlands,		

#### **Important Note**

EffortshavebeenmadetomakethisDistrictEnvironmentalPlaninlinewiththe Model District Environment Plan of CP CB covering the topics given therein and in compliance of the solemn order(s) of the Hon'ble National Green Tribunal. The users of this Plan should bear in mind that this plan is not a substitute to Government rules and regulations but a skeletal frame work with action points and roles and responsibilities of stakeholders. These are only suggestive but not exhaustive.



## Water Quality Data –South 24 Parganas

## West Bengal Pollution Control Board Water Quality Information System



er Criteria
b.nic.in/water-quality-criteria/
nventional treatment but after disinfection (A)
shall be 50 or less
between 6.5 and 8.5
6mg/l or more
2mg/l or less
athing (Organised) ( B )
500 or less
between 6.5 and 8.5
5mg/l or more
3mg/l or less
ntional treatment followed by disinfection ( C )
5000 or less
between 6 and 9
4mg/l or more
3mg/l or less
d Wild life propagation ( D )
between 6.5 and 8.5
4mg/l or more
1.2mg/l or less
ling or Controlled Waste disposal ( E )
between 6.0 and 8.5
Max. 2250
Max. 27
Max. 2mg/1
Below E
Not meeting A,B,C,D & E Criteria

#### West Bengal Pollution Control Board

#### **Central Laboratory**

#### Paribesh Bhawan, 10A, Block LA, Sector III, Salt Lake City, Kolkata 700 106. (033) 2335-5953

#### Data Table - 1

GANGA AT DIAMOND HARBOUR, WEST BENGAL

<b>Station:</b> GANGA AT DIAMOND HARBOUR, WEST BENGAL	River Basin: GANGA	CPCB Station Code: 1469
Sample Date: 28/03/2024	Sample Time: 12:45	
Human Activities: Navigation, fishing	Weather: Sunny	Water Body: Ganga
Frequency Of Monitoring: Quarterly	Use Based Class: C	Approximate Depth(Bottom/Table): 2.00 m
Color & Intensity: Clear	Odour: Odourless	Visible effluent discharge: None

#### Water Quality

Parameter	Test Result	Unit
Ammonia-N	BDL	mg/l
BOD	2.67	mg/l
Conductivity	10007.67	µs/cm
Dissolved O2(DO)	5.95	mg/l
E-coli	680	MPN/100ml
Fecal Coliform	1200	MPN/100ml
Fecal Streptococci	130	MPN/100ml
Nitrate-N	1.13	mg/l
рН	7.20	Unit

Temperature(Water)	33.0	°C
Total Coliform	1700	MPN/100ml
Boron	BDL	mg/l
Calcium	208	mg/l
Chloride	2924.09	mg/l
COD	14.44	mg/l
Fluoride	0.45	mg/l
Magnesium	121.50	mg/l
Nitrite N	0.02	mg/l
Phenolpthalein Alkanity	NIL	mg/l
Phosphate-P	0.02	mg/l
Potassium	42.50	mg/l
Sodium	1120.00	mg/l
Sulphate	360.97	mg/l
Total Alkalinity	280.00	mg/l
Total Dissolved Solids(TDS)	5738.00	mg/l
Total Fixed Solids(TFS)	4892.00	mg/l
Total Suspended Solids(TSS)	172.00	mg/l
Turbidity	34.00	NTU
Total Hardness as CaCo3	1020.00	mg/l
4	1	1

#### Data Table - 2

#### RESIDENTIAL AREA AT SONARPUR

<b>Station:</b> RESIDENTIAL AREA AT SONARPUR	River Basin: GANGA	CPCB Station Code: 1936
Sample Date: 10.10.2023	Sample Time: 13.00	
Human Activities: Domestic	Weather: Sunny	Water Body: Ground Water at Sonarpur
Frequency Of Monitoring: Halfyearly	Use Based Class: A	Approximate Depth(Bottom/Table): 0.00 m
Color & Intensity: Clear	Odour: Odourless	Visible effluent discharge: None

Water Quality			
Parameter	Test Result	Unit	
Ammonia-N	BDL	mg/l	
BOD	0.65	mg/l	
Conductivity	1245.00	µs/cm	
Fecal Coliform	<1.8	MPN/100ml	
Nitrate-N	0.12	mg/l	
рH	6.86	Unit	
Temperature(Water)	31.0	°C	
Total Coliform	<1.8	MPN/100ml	
Boron	BDL	mg/l	
Calcium	152.00	mg/l	
Chloride	109.97	mg/l	
COD	7.08	mg/l	
Fluoride	0.40	mg/l	
Magnesium	55.89	mg/l	
Phenolpthalein Alkanity	NIL	mg/l	
Phosphate-P	0.03	mg/l	

Potassium	4.30	mg/l
Sodium	81.00	mg/l
Sulphate	79.18	mg/l
Total Alkalinity	460.00	mg/l
Total Dissolved Solids(TDS)	808.00	mg/l
Total Fixed Solids(TFS)	642.00	mg/l
Total Hardness as CaCo3	610.0	mg/l
Total Suspended Solids(TSS)	58.00	mg/l
Turbidity	5.40	NTU
Arsenic	BDL	mg/l
Cadmium	BDL	mg/l
Chromium Total	BDL	mg/l
Copper	BDL	mg/l
Iron	1.48	mg/l
Lead	BDL	mg/l
Mercury	BDL	mg/l
Nickel	BDL	mg/l
Zinc	BDL	mg/l
a-BHC	BDL	ppb
a-Endosulphan	BDL	ppb
Aldrin	BDL	ppb
b-Endosulphan	BDL	ppb
Dieldrin	BDL	ppb
g-BHC	BDL	ppb
o,p-DDT	BDL	ppb
p,p-DDT	BDL	ppb

#### Data Table - 3

Ground water at Shyampur, Budge Budge

<b>Station:</b> Ground water at Shyampur, Budge Budge	River Basin: GANGA	CPCB Station Code: 4737
Sample Date: 09.10.2023	Sample Time: 14:45	
Human Activities: Domestic	Weather: Sunny	Water Body: Well
Frequency Of Monitoring: Halfyearl y	Use Based Class: A	Approximate Depth(Bottom/Table): 0.00 m
Color & Intensity: Clear	Odour: Odourless	Visible effluent discharge: None

#### Water Quality Test **Parameter** Unit Result Ammonia-N BDL mg/l BOD 0.45 mg/l Conductivity 3841.67 µs/cm Fecal Coliform <1.8 MPN/100ml Nitrate-N 0.51 mg/l pН 7.25 Unit °C *Temperature(Water)* 28.0 Total Coliform MPN/100ml <1.8 Boron BDL mg/l Calcium 72.00 mg/l Chloride 889.72 mg/l COD 7.08 mg/l Fluoride 0.57 mg/l Magnesium 14.58 mg/l Phenolpthalein Alkanity NIL mg/l Phosphate-P 0.03 mg/l Potassium 3.10 mg/l Sodium 320.0 mg/l Sulphate 17.87 mg/l Total Alkalinity 800.0 mg/l mg/l Total Dissolved Solids(TDS) 2298.00 Total Fixed Solids(TFS) 2172.00 mg/l Total Hardness as CaCo3 240.0 mg/l Total Suspended Solids(TSS) 96.000 mg/l

Turbidity	105.00	NTU
Arsenic	BDL	mg/l
Cadmium	BDL	mg/l
Chromium Total	BDL	mg/l
Copper	BDL	mg/l
Iron	14.17	mg/l
Lead	BDL	mg/l
Mercury	BDL	mg/l
Nickel	BDL	mg/l
Zinc	BDL	mg/l
а-ВНС	BDL	ppb
a-Endosulphan	BDL	ppb
Aldrin	BDL	ppb
b-Endosulphan	BDL	ppb
Dieldrin	BDL	ppb
g-BHC	BDL	ppb
o,p-DDT	BDL	ppb
p,p-DDT	BDL	ppb

#### Data Table - 4

AMTOLA ON DIAMOND HARBOUR ROAD, 24 PARGANAS (S)

<b>Station:</b> AMTOLA ON DIAMOND HARBOUR ROAD, 24 PARGANAS (S)	<b>River Basin:</b> GANGA	CPCB Station Code: 2547
Sample Date: 04.10.2023	Sample Time: 14.45	
Human Activities: Domestic	Weather: Rainy	Water Body: null
Frequency Of Monitoring: Halfyearly	Use Based	Approximate Depth(Bottom/Table): 0.00 m
Color & Intensity: Clear	Odour: Odourless	Visible effluent discharge: None

Water Quality			
Parameter	Test Result	Unit	
Ammonia-N	0.27	mg/l	
BOD	0.60	mg/l	
Conductivity	2254.83	µs/cm	
Fecal Coliform	4.5	MPN/100ml	
Nitrate-N	0.37	mg/l	

рН	7.14	Unit
Temperature(Water)	28.0	°C
Total Coliform	40	MPN/100ml
Boron	BDL	mg/l
Calcium	144.00	mg/l
Chloride	239.93	mg/l
COD	8.84	mg/l
Fluoride	0.31	mg/l
Magnesium	8.91	mg/l
Phenolpthalein Alkanity	NIL	mg/l
Phosphate-P	0.08	mg/l
Potassium	4.30	mg/l
Sodium	260.00	mg/l
Sulphate	56.03	mg/l
Total Alkalinity	900.00	mg/l
Total Dissolved Solids(TDS)	1976.00	mg/l
Total Fixed Solids(TFS)	1812.00	mg/l
Total Hardness as CaCo3	730.00	mg/l
Total Suspended Solids(TSS)	42.00	mg/l
Turbidity	1.95	NTU
Arsenic	BDL	mg/l
Cadmium	BDL	mg/l
Chromium Total	BDL	mg/l
Copper	BDL	mg/l
Iron	BDL	mg/l
Lead	BDL	mg/l
Mercury	BDL	mg/l
Nickel	BDL	mg/l
Zinc	BDL	mg/l
а-ВНС	BDL	ppb
a-Endosulphan	BDL	ppb
Aldrin	BDL	ppb
b-Endosulphan	BDL	ppb
Dieldrin	BDL	ppb
g-BHC	BDL	ppb
o,p-DDT	BDL	ppb
p,p-DDT	BDL	ppb



## ANNEXURE -11

### Air Quality Data –South 24 Parganas West Bengal Pollution Control Board Air Quality Information System



Air Quality of 24 Parganas(S) as on 29/03/2024

Source : http://emis.wbpcb.gov.in/airquality/JSP/aq/districtwiseReport.jsp

Pollutant	Concentration (µg/m <sup>3</sup> )
PM2.5	44.00
PM10	82.67
NO2	29.17
SO2	3.17

#### Air Quality Status: Satisfactory

Air Quality Index (AQI)				
AQI	Remark	Color Code	Possible Health Impacts	
0-50	Good		Minimal Impact	
51 100			Minor breathing discomfort to	
51-100	51-100 Satisfactory		sensitive people	
			Breathing discomfort to the people	
101-200	101-200 Moderate		with lung, heart disease, children and	
			older adults	
201 200	Deen		Breathing discomfort to people on	
201-300	201-300 Poor		prolonged exposure	
201 400	201.400 V. D		Respiratory illness to the people on	
301-400	301-400 Very Poor		prolonged exposure	
> 100	. 100		Respiratory effects even on healthy	
>400 Severe		people		

	6	Concentration in Ambient Air		Γ	
S. No.	Pollutants	Time Weighted Average	Industrial, Residential, Rural and other Areas	Ecologically Sensitive Area (notified by Central Government)	Methods of Measurement
1	Sulphur Dioxide	Annual*	50	20	1. Improved West and Gaeke
- 8	(SO <sub>2</sub> ), µg/m <sup>3</sup>	24 Hours**	80	80	2. Ultraviolet Fluorescence
2	Nitrogen Dioxide	Annual*	40	30	1. Modified Jacob & Hochheiser
	(NO2), µg/m <sup>3</sup>	24 Hours**	80	80	2. Chemiluminescence
3	Particulate Matter (Size <10µm) or PMio µg/m <sup>3</sup>	Annual* 24 Hours**	60 100	60 100	1. Gravimetric 2. TEOM 3. Beta attenuation
4	Particulate Matter (Size <2.5 µm) or PM25	Annual*	40	40	1. Gravimetric 2. TEOM
	ug/m <sup>3</sup>	24 Hours **	60	60	3. Beta attenuation
5	Ozone (O <sub>2</sub> ), µg/m <sup>3</sup>	8 hours**	100	100	1. UV photometric
		1 hours **	180	180	2. Chemiluminescence 3. Chemical Method
6 Lead (Pb), µg/m <sup>3</sup>	Lead (Pb), µg/m <sup>2</sup>	Annual *	0.50	0.50	<ol> <li>AAS/ICP Method after sampling using EPM 2000 or equivalent filter</li> </ol>
		24 Hour**	1.0	1.0	paper 2. ED-XRF using Teflon filter
7	Carbon Monoxide (CO),	8 Hours **	02	02	Non dispersive Infra Red (NDIR)
	mg/m <sup>3</sup>	1 Hour**	04	04	Spectroscopy
8	Ammonia (NHs), µg/m <sup>3</sup>	Annual*	100	100	1. Chemiluminescence
		24 Hour**	400	400	2. Indophernol blue method
9	Benzene (CeHs) , µg/m <sup>3</sup>	Annual *	05	05	<ol> <li>Gas chromatography based continuous analyzer</li> <li>Adsorption and Desorption followed by GC analysis</li> </ol>
10	Benzo(a)Pyrene (BaP)- particulate phase only, ng/m <sup>3</sup>	Annual*	01	01	Solvent extraction followed by HPLC/GC analysis
11	Arsenic (As), ng/m <sup>3</sup>	Annual*	06	06	AAS/ICP method after sampling on EPM 2000 or equivalent filter paper
12	Nickel (Ni), ng/m <sup>3</sup>	Annual*	20	20	AAS/ICP method after sampling on EPM 2000 or equivalent filter paper

## Revised National Ambient Air Quality Standards (NAAQS) [NAAQS Notification dated 18<sup>th</sup> November, 2009]

\* Annual Arithmetic mean of minimum 104 measurements in a year at a particular site taken twice a week 24 hourly at uniform interval.\*\* 24 hourly 08 hourly or 01 hourly monitored values, as applicable shall be compiled with 98% of the time in a year. 2% of the time, they may exceed the limits but not on two consecutive days of monitoring. NOTE: Whenever and wherever monitoring results on two consecutive days of monitoring exceed the limits specified above for the respective category, it shall be considered adequate reason to institute regular or continuous monitoring and further investigation.

## ANNEXURE - III

#### Important Environmental Laws and Regulations for Coastal Districts

Major Acts/ Policies related to Coastal Zone Management	Brief description of the Acts/ Policies
Environmental Protection Act, 1986	Under this, the Coastal Regulation Zone 1991 has been notified. It authorizes the central government to protect and improve environmental quality, control and reduce pollution from all sources, and prohibit or restrict the setting and /or operation of any industrial facility on environmental grounds.
Major Port Trust Act, 1963	Protection of environment and containing discharge of noxious wastes/filth/rubbish
The Indian Ports Act, 1908	Enactment relating to ports and port charges. Provides for rules for the safety of shipping and conservation of ports.
Merchant Shipping Act, 1958	Control of pollution from ships and off-shore platforms
The National Environment Tribunal Act, 1995	This has been created to award compensation for damages to persons, property and the environment arising from any activity involving hazardous substances
The National Green Tribunal Act, 2010	The Act provides for the establishment of a National grren tribunal for the effective and expeditious disposal of cases relating to environmental protection, conservation of forests, and etc.
Maritimes Zones Act, 1976	Describes various zones such as territorial waters, EEZ, Continental shelf etc.
Coast Guard Act, 1978	Provides levying of heavy penalties for the pollution of port waters In 1993, Coast Guard under Ministry of Defence, made directly responsible for combating marine pollution. National Oil Spill Disaster Contingency Plan, formulated in 1996, under Coast Guard Act lays down action to be taken in the event of oil spills.
Hazardous Waste Management Act, 1989	It deals with proper collection, reception, treatment, storage and disposal of hazardous wastes.
Water (Prevention & Control of Pollution ) Act, 1974	Control of pollution from land-based sources includes tidal waters, unlike many other countries and has jurisdiction upto 5 km in the sea.
Biological Diversity Act, 2002	The Act covers conservation, use of biological resources and associated knowledge occurring in India for commercial or research purposes or for the purposes of bio-survey and bio-utilisation. It provides a framework for access to biological resources and sharing the benefits arising out of such access and use. The Act also includes in its ambit the transfer of research results and application for intellectual property rights (IPRs) relating to Indian biological resources.

Indian Fisheries Act, 1897	Offers protection to fisheries against explosives or dynamites.
Marine Fishing Regulation Act (MFRA), 1978	A model act, which provides guidelines to the maritime states to enact laws for protection to marine fisheries by regulating fishing in the territorial waters. The measures include: regulation of mesh size and gear, reservation of zones for various fishing sectors and also declaration of closed seasons. Laws framed and amended from time to time by different maritime states. Coastal states ban fishing during closed season. Different closure period for different states.
Deep Sea Fishing Policy, 1991	Allows foreign fishing vessels into Indian waters beyond 12 nautical miles. Protests from local fishermen Charter and leasing operations of foreign trawlers suspended in 1997.No granting of new licences to joint venture companies operating in the EEZ Deep Sea Fishing Policy, 1991 practically scrapped in 1997.
Forest Conservation Act, 1980	The Act is an interface between conservation and development. It also permits judicious and regulated use of forest land for non-forestry purposes.
Wildlife Protection Act, 1972	Offers protection to marine biota. Creates conditions favourable for <i>in situ</i> conservation of fauna and flora. Amended in 1991 to prohibit fishing within the sanctuary area Gahirmatha, annual mass nesting place for Olive Ridley turtle, an endangered species, accorded the status of marine sanctuary in 1997. Amended in 2001 to include several species of fish, corals, sea cucumbers and sea shells in Schedule I and III. Whale shark placed in schedule I.
Forest Conservation Act, 1980	Forest Conservation Act, 1980 provides for regulatory mechanism controlling indiscriminate diversion of forest lands for non-forestry purposes and strives to maintain a balance between conservation and development needs. The Act also provides for compensatory afforestation, catchment area treatment plan, wild life habitat improvement plan and rehabilitation plan in case diversion of forest land for non-forest purposes is approved.
Coastal Regulation Zone Notification 1991, 2011, 2019	The objective of the original CRZ Notification was protection and sustainable development of the coastal stretches and marine environment through sustainable coastal zone management practices based on sound scientific principles taking into account the vulnerability of the coast to natural hazards, sustainable livelihood security for local communities, and conservation of ecologically and culturally significant coastal resources.

# DISTRICT ENVIRONMENT PLAN 2024

south 24 parganas, West Bengal